

Continuing to Grow the Use of GIS Technologies

Catherine Hams (Senior GIS Analyst)

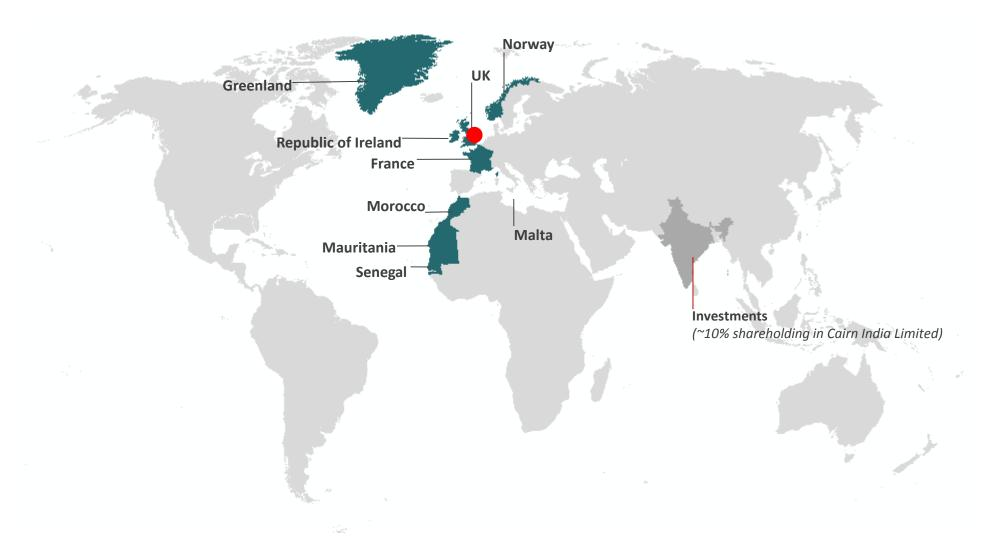
Delivering value from discovery and development



Cairn Energy PLC



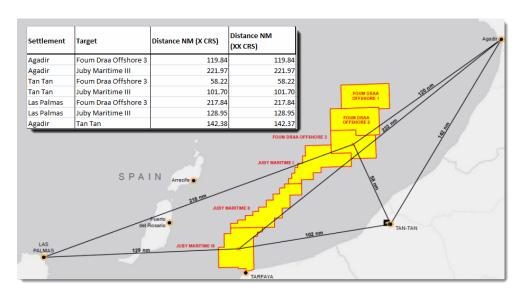
At a glance



Our users November 2014



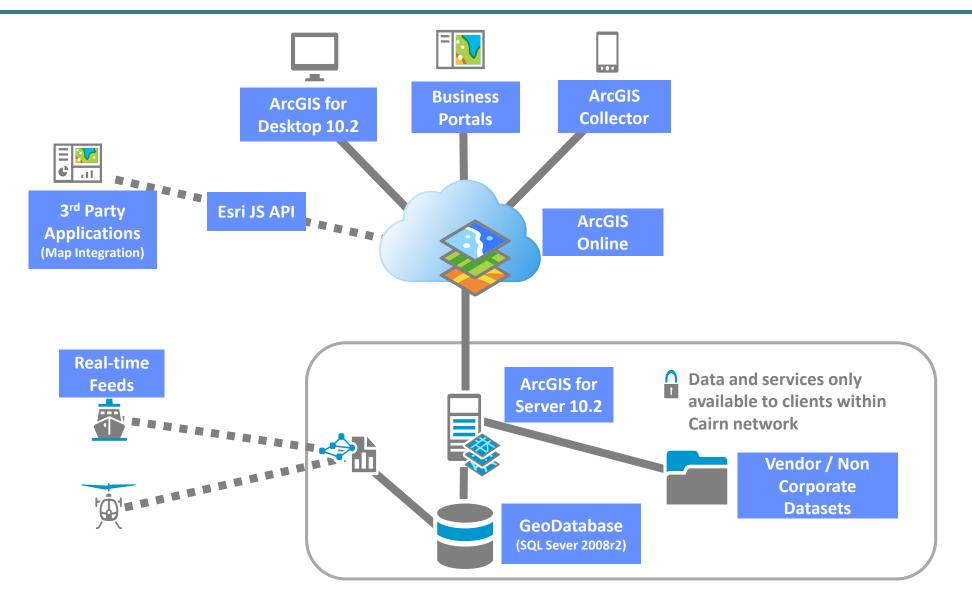
- 2012 Basic Use
 - Static maps, few standards
- > 2013 Growth in awareness
- 2013 Growth in traditional field
 - Play fairway analysis
 - > GDE mapping
 - Plate reconstruction





The solution November 2014





2015

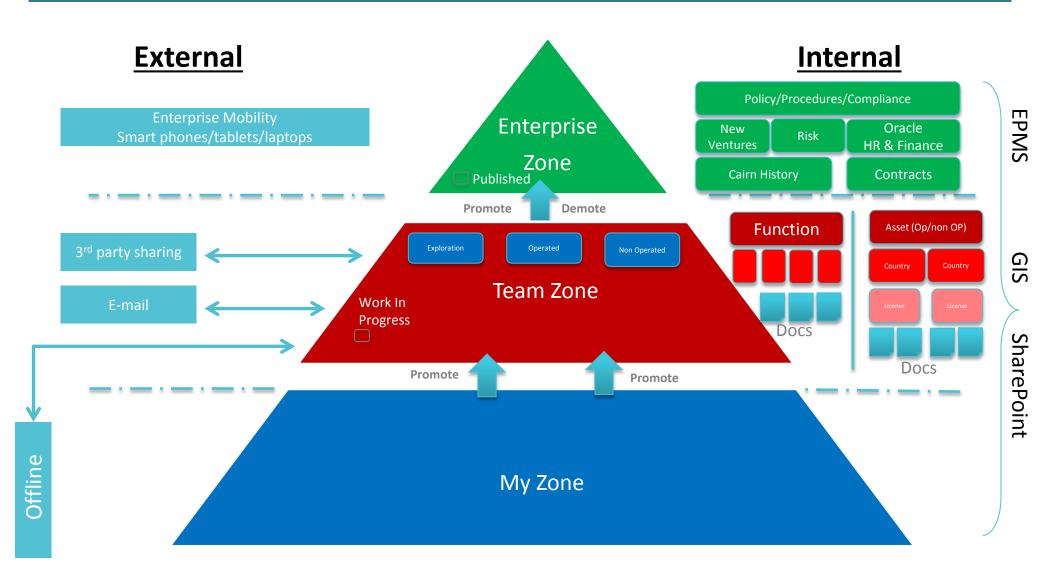


The next chapter

- Business realignment effective 1st January
 - > Formation of a new Information Services (IS) group including GIS
 - Development of an IS Strategy (in progress)

Cairn's Information Architecture – for Users



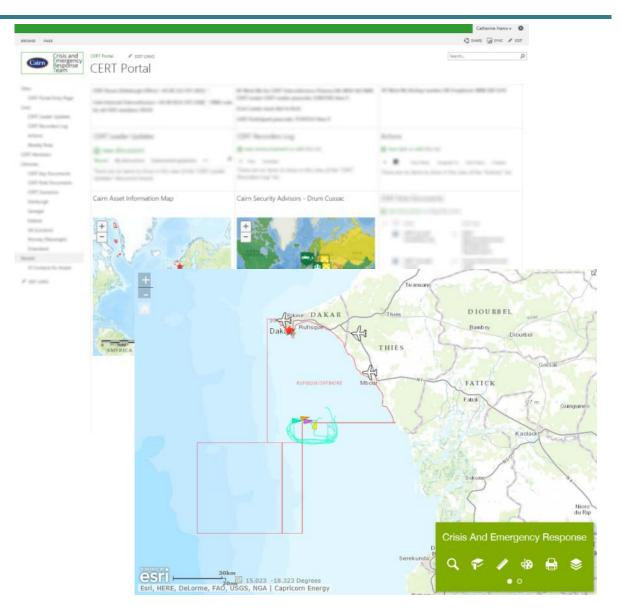


Cairn

Collaboration / Integration

Crisis and Emergency Response

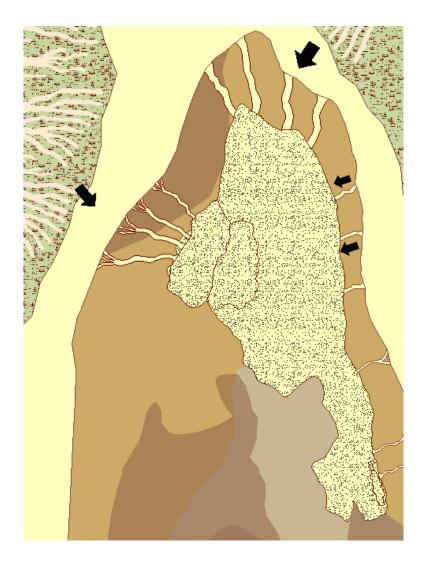
- SharePoint 2013
- Real-time feeds API
- Security and risk API





Decision making

- Traditional and new Desktop tools
 - > GDE, play fairway and plate reconstruction
- Content creation, analysis and access
- Data management work flows and processes

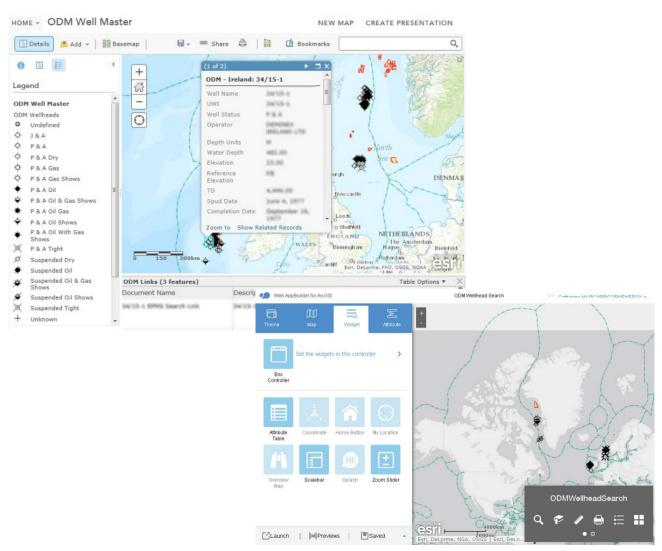




Accessibility / Collaboration / Cost Optimisation

ODM - Wellhead master

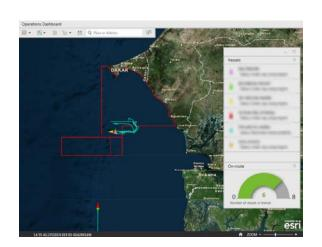
- SQL Server Table Views
- Published event layers
- Links to EPMS

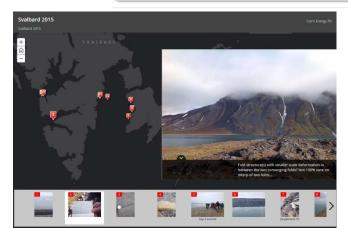


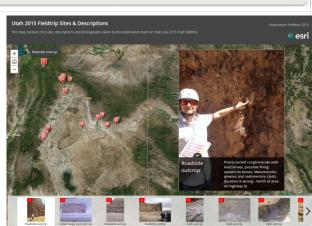


Information accessibility

- Data management
- Access
 - Desktop
 - > Web
 - Mobile





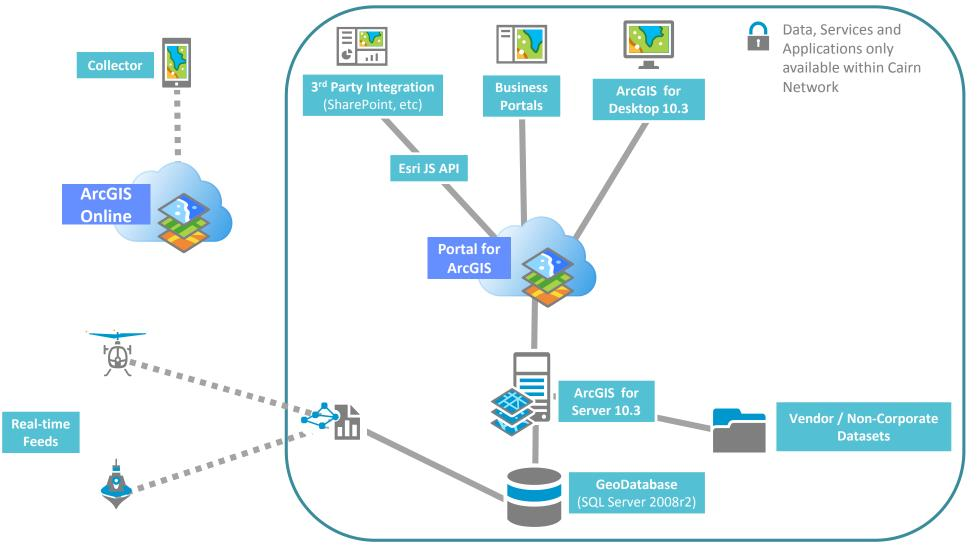




2015



November 2015



What's next



Integrate, access, collaborate and share

- Licence portals
- ODM & CERT Phase 2
- SeisInfo POC
- LAS Viewer POC

2016 Possibilities

- SharePoint (further integration)
- Citrix
- ArcGIS Pro review
- Enterprise Search

Any questions?



Catherine Hams

- Senior GIS Analyst
- Email: catherine.hams@cairnenergy.com

www.cairnenergy.com



Follow us on Twitter



Download our IR iPad App



View our YouTube Channel