Federal GIS Conference 2014

February 10–11, 2014 | Washington DC



Mapping for the Non-GIS Staff in Your Agency

Charmel Menzel

Mapping Flood Gates are Opened For Non-GIS Staff with Esri Maps for Office

. 11 -

.....

322 10.000 Sec.

1000.0 (Arritante

10000 Cellingue 100

Sec. 1 track a

100 Committee into

lants.

100 No. 1 Village

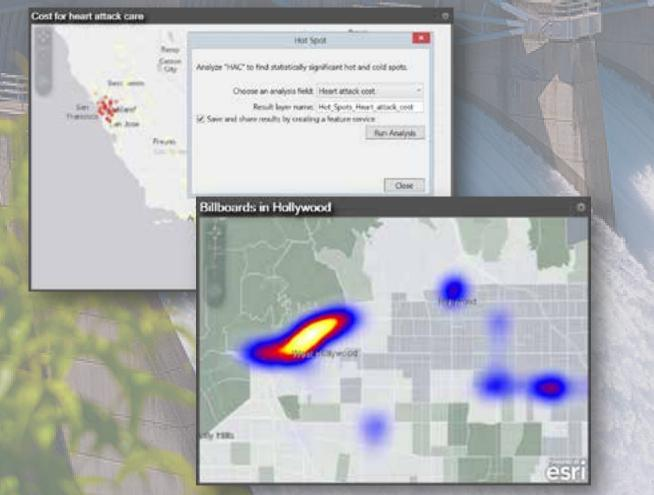
minter.

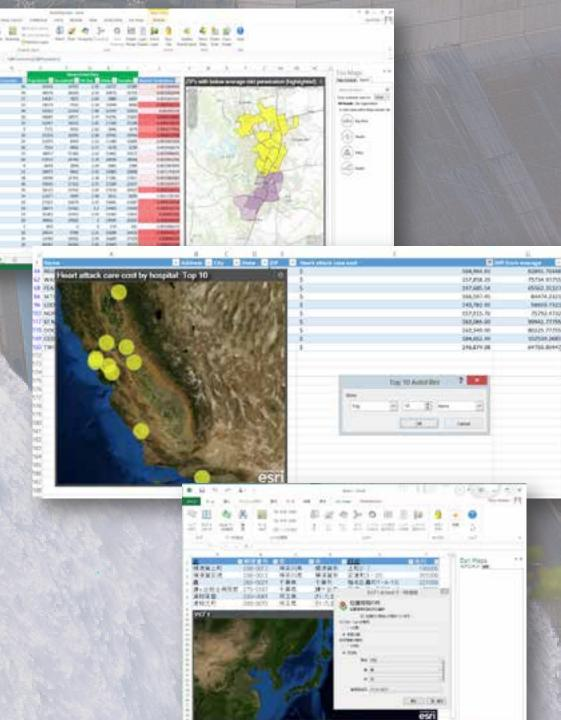
COMM-1 Aller Lines Aller Lines Aller Lines Aller Lines Aller Lines Aller Lines

See. 1

and the late -CHINE & Acres 44

- 211



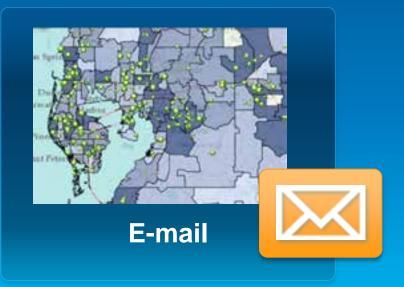












Esri Maps for Office



Additional Session

Location Analytics and Healthcare
5:15 – 6:15
Room: 150B



Understanding our world.