Esri International User Conference | San Diego, CA Homeland Security Summit

Anatomy of a Real Time Crime Center

"Building a Midsize Law Enforcement Agency Response"




Where Ogden Started...

- Pin Maps and Early Thinking
- Dealing with Limited Finances
 - Needed to build one step at a time
 - Utilized grants for regional benefit



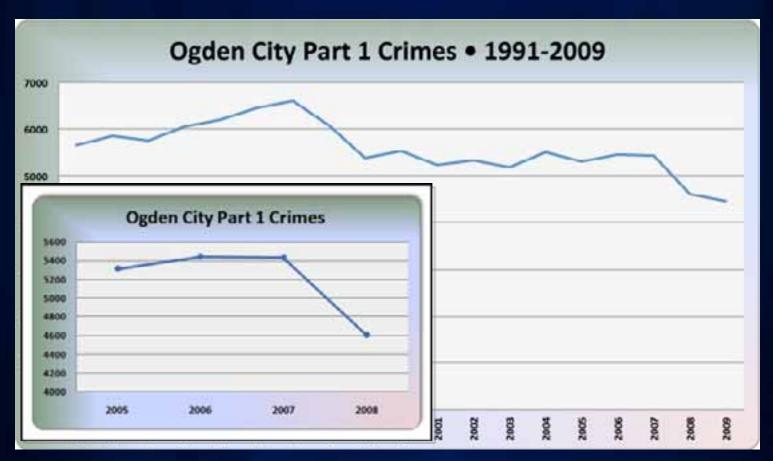
- Solidified a regional CAD/RMS
- Building a statewide radio network
- Developed a Long Range Strategy
 - Leaned on trusted advisors
- Instituted a Crime Analysis Effort
 - Regional benefit and availability







Impact of Technology and Analysis Change



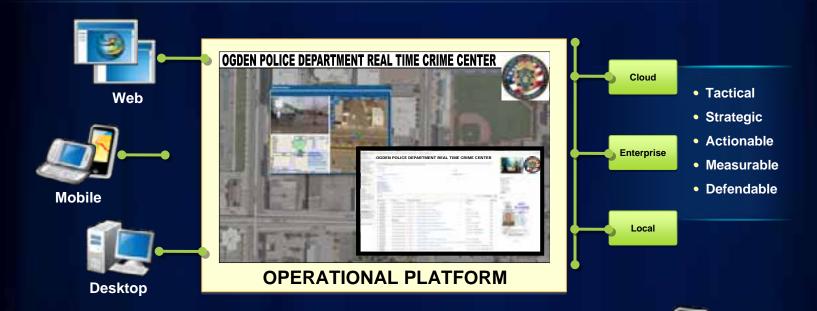
With the implementation of geo enabled CAD/RMS, a Crime Analysis and Crime Reduction Unit, Part 1 Crimes dropped. *The Next Step:* Combat Real Time Crime!



Ogden Police Real Time Crime Center - "The Trailer!"







A daily "operational" small scale Fusion and Rapid Response Center Queries existing police databases and GIS resources/capabilities

Custom built by CyberTech using Fusion Core components, i.e., (Microsoft SharePoint and Esri mapping technology).

Leveraging in-house, commercial and Esri's broad business partner relationships.

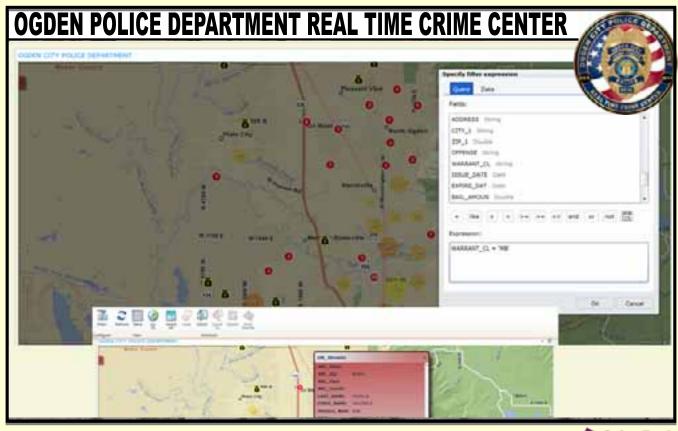




OPERATIONAL PLATFORM







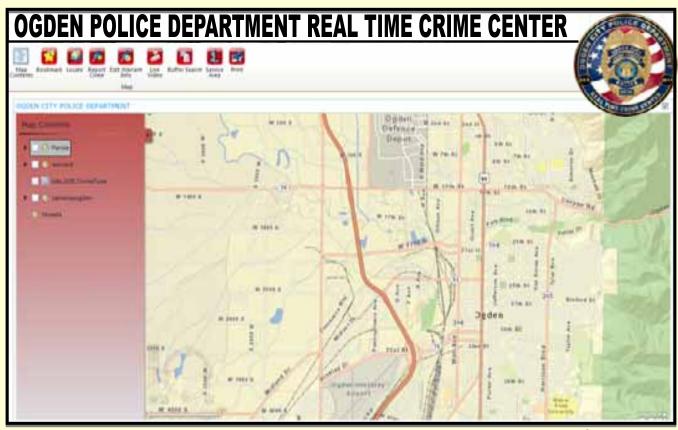








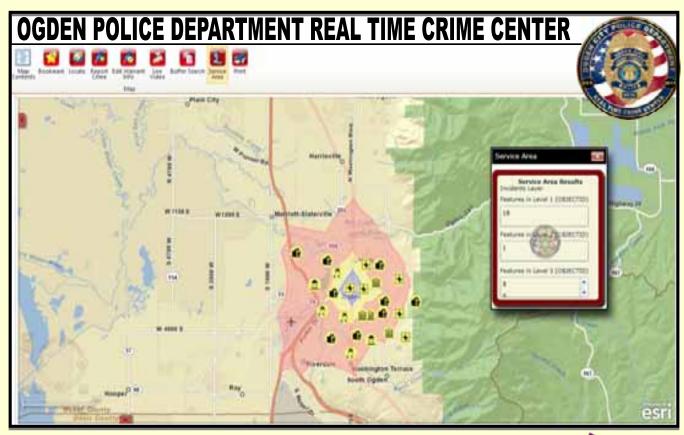






















Daily Workflow of the ATAC



- Monitoring incoming Calls for Service
- Reviewing incoming Tips, Leads and Suspicious Activity Reports
- Reviewing "Citizen Engagement" Information (iOgden, etc.)
- Reviewing previously reported Part One Crimes
- Preparing Briefing Notes
- Developing Proactive Policing Strategies based on actionable information
- Preparing Compstat and other crime analysis products

June 18, 2011



Dispatch receives a call from Narcotic Strike Force Officers who are serving an arrest warrant, that shots have been fired at 234-24th Street.

Suspect is identified as a parolee named Jason Valdez.



Dispatch and ATAC Begin Tandem Response...

DISPATCH

Dispatch identifies involved officers and in concert with on-duty command staff begins to assign support staff and deal with incoming calls and establishing a perimeter.



ATAC and COMMAND STAFF



ATAC immediately assesses perimeter needs and starts supplying relevant information to responding officers.



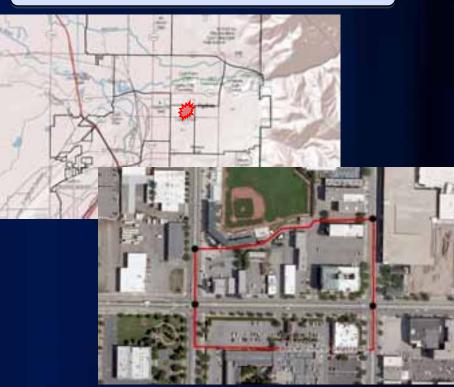
Dispatch and ATAC Begin Tandem Response...

DISPATCH

Dispatch identifies involved officers and in concert with on-duty command staff begins to assign support staff and deal with incoming calls and establishing a perimeter.



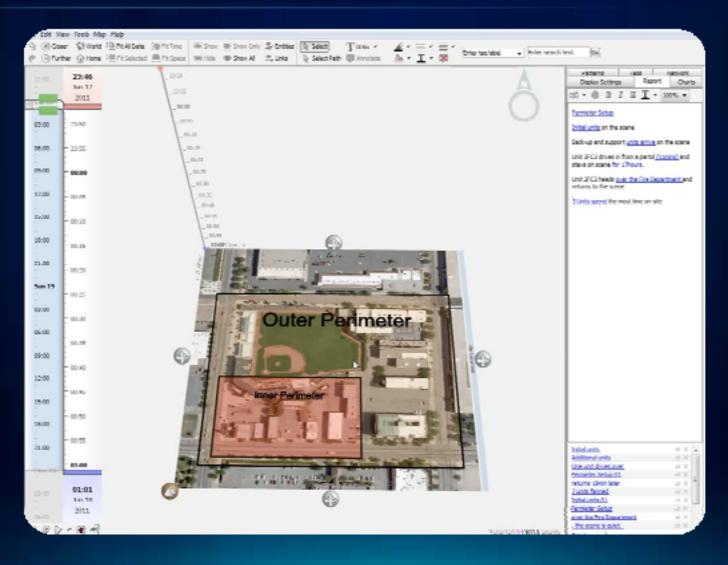
ATAC and COMMAND STAFF



ATAC immediately assesses perimeter needs and starts supplying relevant information to responding officers.



Coordinating Resources and Situational Awareness



Detailed Maps and 3D Imagery



Providing Actionable Intelligence...

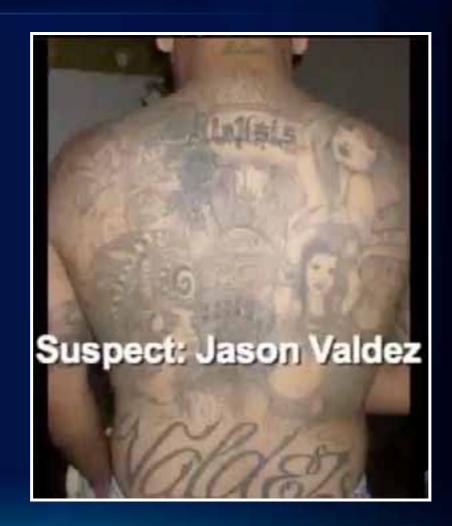
ATAC

Jason Valdez Hostage Situation

- June 18, 2011 17 hr hostage situation
- Suspect on Parole
- Wanted on a felony drug warrant
- Fired shots at police
- Had a hostage

Data is delivered on suspect

- Criminal history
- Parole agent notification
- Support network to help mitigate

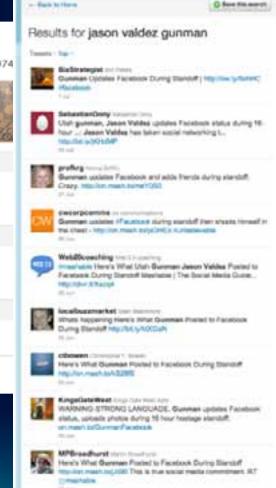


Stabilized Scene and Gathering Intelligence... builther 10 james sakibut yanmar **ATAC** - Sun to Hara Social Networking Jason Valdez +1 Add Friend Territor San - Suspect using Facebook where Born on August 26, 1974 valuable intelligence can be found - Twitter feeds from community Activities and Interests - Impact of television, during event Other MEXICAN WORD OF THE DAY and after Basic Information Interested In

side forever is fore on the side we die but mubitie we are in a side of furnity for the property of the same of th

the world because us not on his side we die but mubitle we are in his

Contact Information



Here Public III

Response Based on Actionable Intelligence

ATAC

Plan of action can be discussed and modeled in the ATAC with ArcGIS Explorer map interaction





The Epilogue...





Police Department is evolving through this process

Command Staff is required to understand spatial analysis and this type of understanding is flowing from the top – down

Future rollouts of the ATAC include larger camera infrastructure, more non-police camera integration and aerial capability support with a blimp which will be discussed in the Esri Law Enforcement SIG Session (Thursday at noon).

Questions?

Special thanks to:

Esri's Law Enforcement Team
Esri's Business Partners, CyberTech, Microsoft
FeelingSoftware and Oculus/GeoTime



JonGreiner@ogdencity.com