WELCOME Esri Ocean GIS Forum

November 4–6, 2015 | Redlands, California

Thank You to Our Sponsors

Platinum



Gold






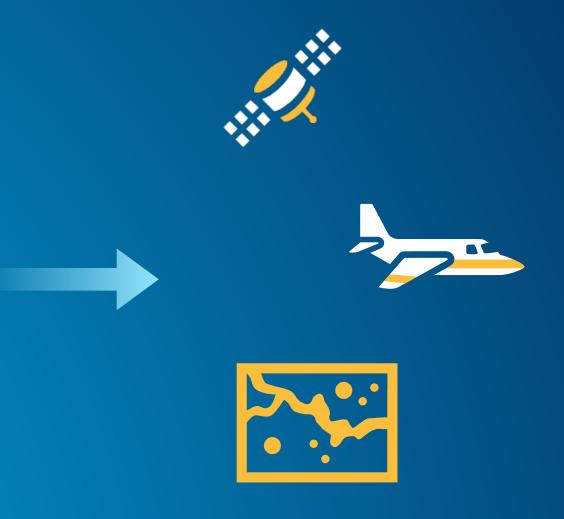
Esri and the Science Community

Medical Science Applied Biological Science Materials Science Materi

Science has changed




Tripod signal with tin cone constructed by survey crews under direction of Ferdinand Hassler.



Credit: NOAA John Farley collection

Science has changed



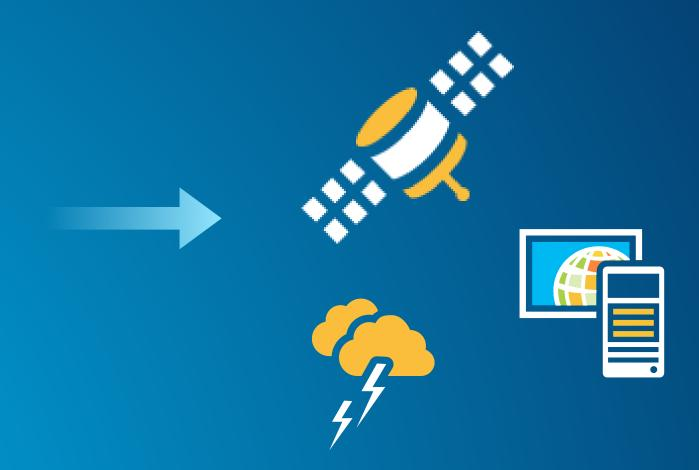


Photo Credit: NOAA People collection

Renewable Energy



Photo Credit: NOAA's America's Coastlines Collection Photographer: Barbara Taylor NMFS/SWFSC/PRD

Renewable Energy



Credit: Bureau of Energy Management

Renewable Energy

- 1. Depth
- 2. Slope
- 3. Distance from ports
- 4. Distance from shore
- **5. Distance from shipping lanes**
- 6. Ship traffic
- 7. Current magnitude



