

Esri International User Conference | San Diego, CA Technical Workshops | July 13, 2011

Creating Web Applications with ArcGIS

Bern Szukalski, Jeremy Bartley, and Derek Law

Agenda

- Intelligent web maps
- Creating a web map
- Sharing web maps
- Building web applications
- Summary

ArcGIS Online

Find, create, and share geographic information

- GIS for everyone
 - Empowering the non-GIS expert!
- Public and Private Groups
- Hosted Web applications:
 - ArcGIS.com Viewer
 - ArcGIS Explorer Online
- Map templates



ArcGIS.com viewer and ArcGIS Explorer Online

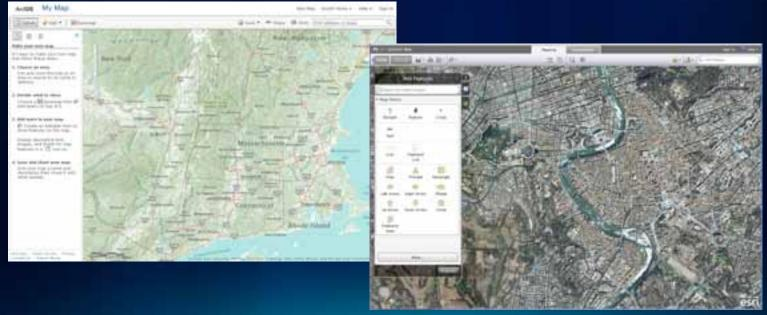
Two viewers – similar functionality

ArcGIS.com viewer

- JavaScript Application
- View presentations

ArcGIS Explorer Online

- Silverlight Application
- Create and view presentations
- Dashboard



What is a web map?

The foundation for your maps and applications

Intelligent Maps

Services And Data

Supporting

- Visualization
- Editing
- Popups
- Analysis
- Time

One web map can be used anywhere



Share your web map

- Link to another web site or blog
- Facebook or Twitter





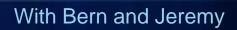
One web map – many uses

ArcGIS Online templates

 Easily create a web application for a web map with predefined templates



Demo





ArcGIS' ready-to-use Configurable Web Apps



ArcGIS Viewer for Flex



ArcGIS Viewer for Silverlight



ArcGIS for SharePoint

http://resources.arcgis.com/content/web/web-apps

ArcGIS Viewer for Silverlight

Built on the ArcGIS API for Silverlight

- Easily and quickly build Web applications
- Includes Application Builder
 - WYSIWYG user experience
- No programming, nor configuration file editing
- Ideal for novice Web application creators
- Extensible with Silverlight API





betacommunity.esri.com

Currently beta 2 release

ArcGIS Viewer for Flex

Built on the ArcGIS API for Flex

- Configure application via XML files
 - Look and feel
 - Capabilities
 - Content
- Ideal for focused/vertical applications
- Extensible with Flex API





esri.com/flexviewer

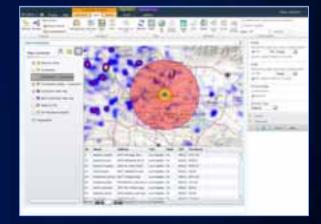
Formerly 'Sample Flex Viewer', now fully supported

ArcGIS for SharePoint

Configurable Map part

- Includes several components
 - Map Web Part
 - Geocoding Workflow
 - Location Field
- Ideal for
 - Spatially enabling SharePoint data
 - Adding GIS to your business data





esri.com/sharepoint

Install as another configurable Microsoft SharePoint part



Summary

- Intelligent Web Map
 - Foundation for your maps and apps
 - Can be leveraged in many ways
- ArcGIS offers may ready-to-deploy solutions for creating Web applications
 - All of them work with Web Maps
- Online evaluations

www.esri.com/sessionevals



