

Real-Time GIS: Applying Real-Time Analytics

Mark Bramer

Esri Professional Services

mbramer@esri.com

2016 ESRI
PETROLEUM
GIS CONFERENCE



Real-Time GIS

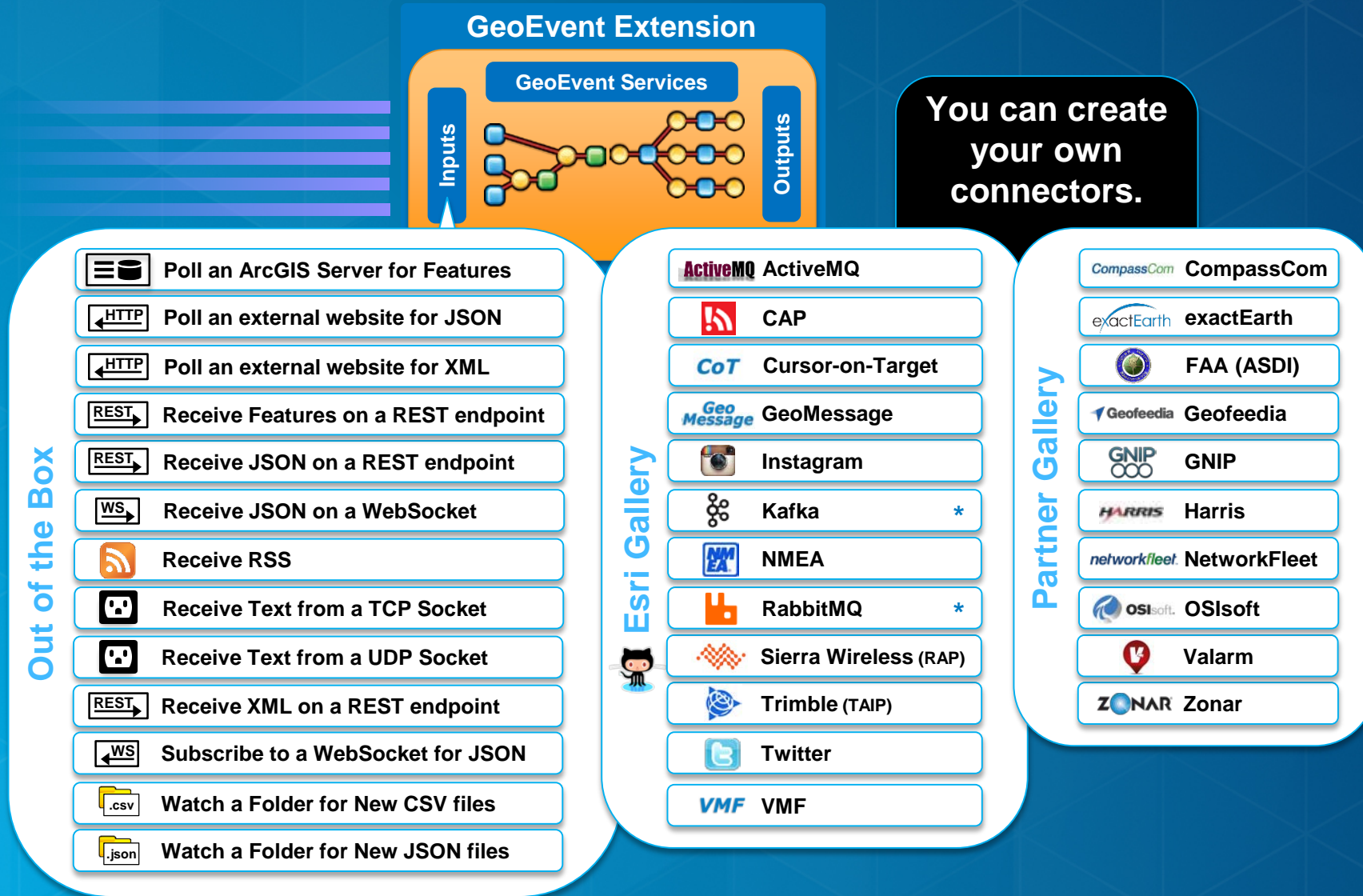
Integration and exploitation of streaming data

- Integrates real-time streaming data into ArcGIS
- Performs continuous processing and real-time analytics
- Sends updates and alerts to those who need it where they need it



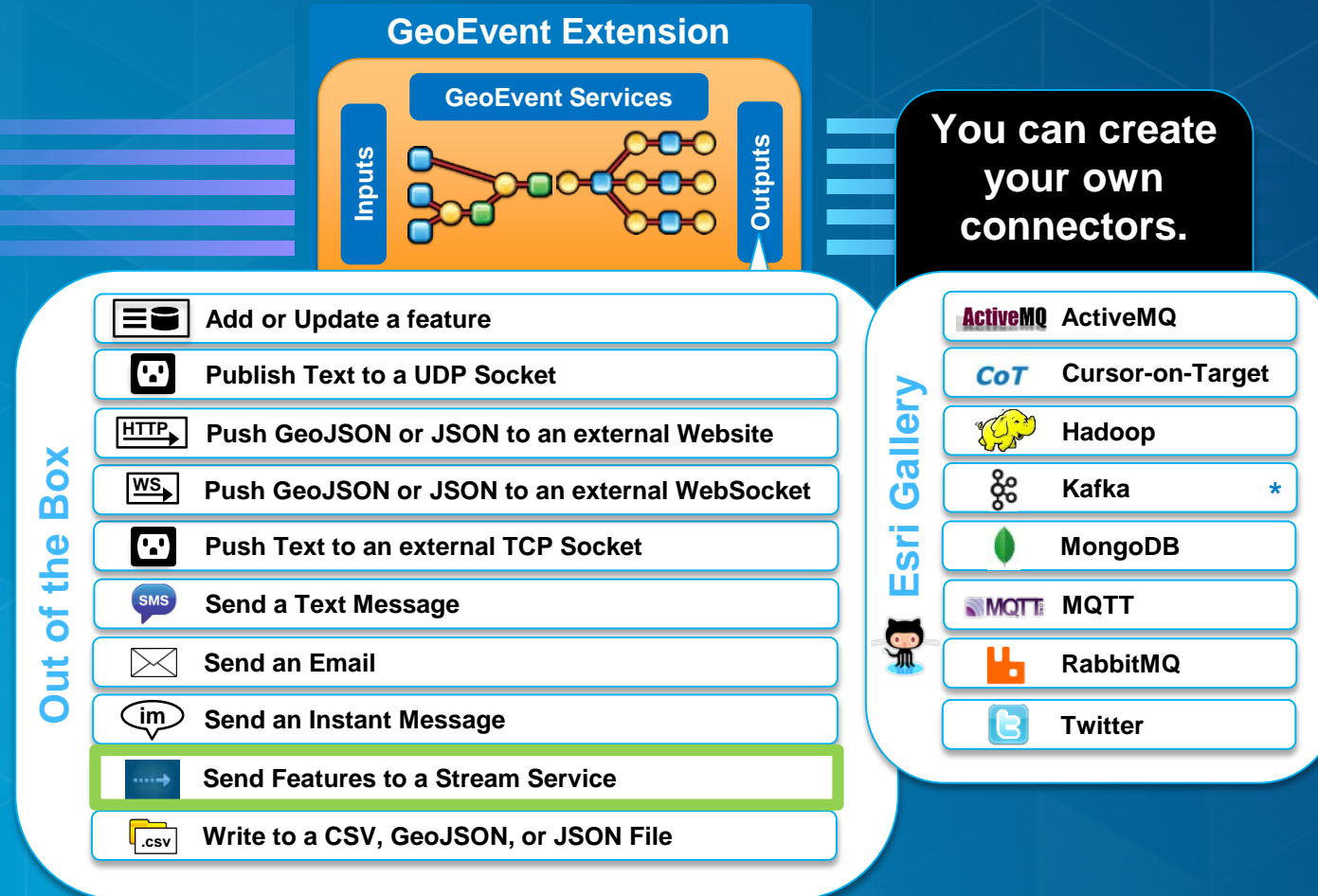
Receiving Real-Time Data

Easily integrate real-time streaming data into ArcGIS using an Input Connector



How do I update and alert those who need it where they need it?

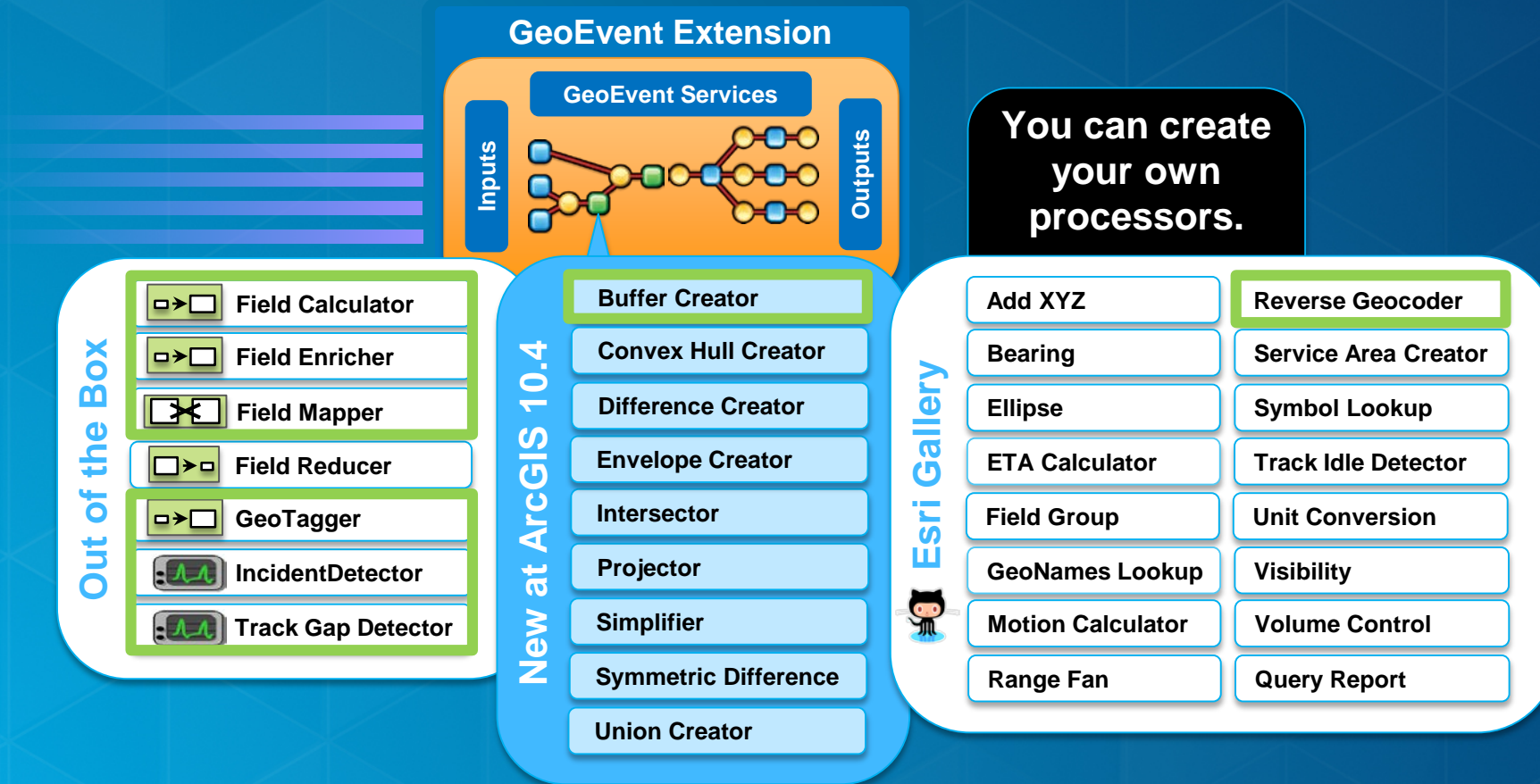
Easily disseminate notifications, alerts, and updates using an Output Connector



Applying real-time analytics

GeoEvent Processing

- You can perform continuous analytics on GeoEvents as they are received using a **processor**.



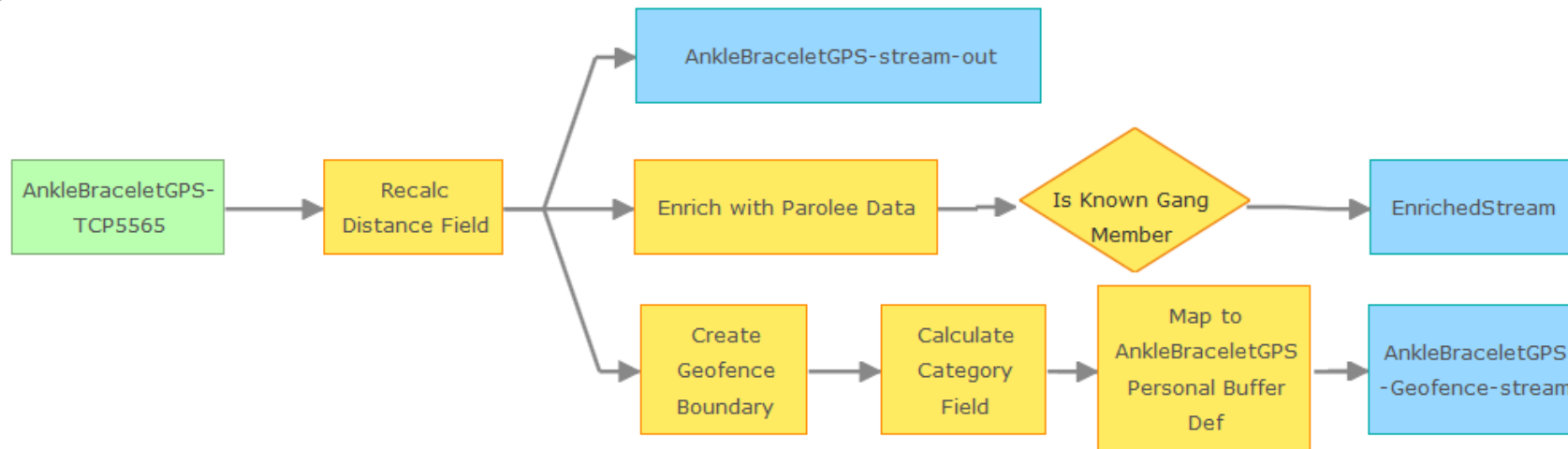
Applying real-time analytics

Perform real-time analytics by defining a GeoEvent Service

- A **GeoEvent Service** configures the flow of GeoEvents,
 - The **Filtering** and **GeoEvent Processing** steps to perform,
 - what input(s) to apply them to,
 - and what output(s) to send the results to.

1 - Parolees of Interest Location Buffering *

Track paroled convicts via ankle bracelet GPS. Recalculate distance traveled from feet to miles, output to stream for mapping, enrich with file data and filter known gang members, create a 25m buffer around each one for dynamic geofencing.

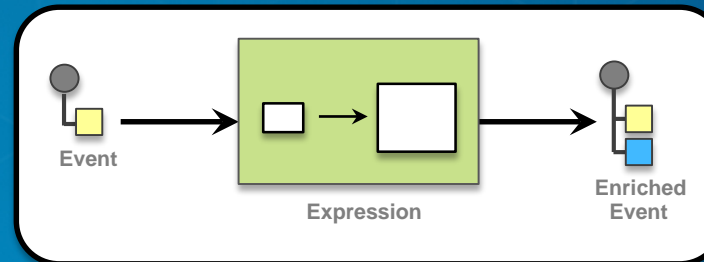


GeoEvent Processing

Calculate new fields on a GeoEvent

- A **Field Calculator** processor uses an expression to
 - calculate a new field or update an existing field.
 - Expressions can be mathematical expressions, string operations, or regular expressions.

SuspectID	V10987
Date	1405176845553
BatteryLevel	Low
Distance	105.6
Speed	1.2
Course	186.4
geometry	-117.123..., 36.064...



Convert from
Feet to Miles
Expression:

$\text{Distance} / 5280$

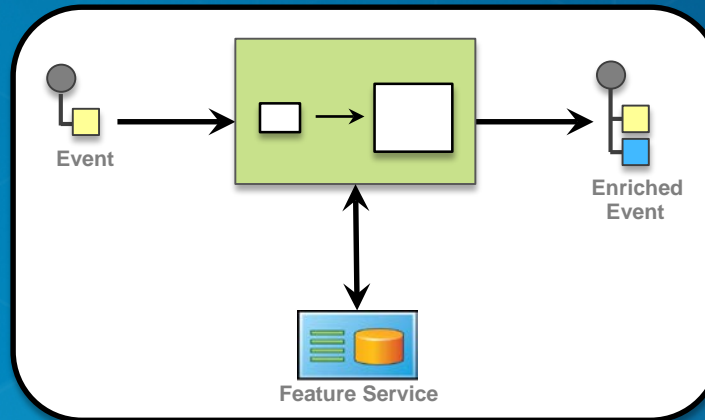
SuspectID	V10987
Date	1405176845553
BatteryLevel	Low
Distance	0.02
Speed	1.2
Course	186.4
geometry	-117.123..., 36.064...

GeoEvent Processing

Enrich a GeoEvent with new fields

- A **Field Enricher** processor
 - Uses a field on the incoming GeoEvent to join with another data source and retrieve fields.
 - After the Field Enricher retrieves the required data from a data source, it enriches the GeoEvent with new fields derived from the source.

SuspectID	V10987
Date	1405176845553
BatteryLevel	Low
Distance	105.6
Speed	1.2
Course	186.4
geometry	-117.123..., 36.064...



SuspectID	V10987
Date	1405176845553
BatteryLevel	Low
Distance	105.6
Speed	1.2
Course	186.4
geometry	-117.123..., 36.064...
NoContact	F65432
NoEntry	Pass Christian School

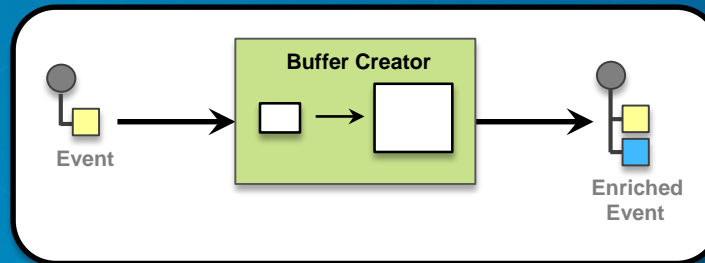
SuspectID	NoContact	NoEntry
K90123		Temecula gangland
V10987	F65432	Pass Christian School
...

GeoEvent Processing

Enrich the geometry of a GeoEvent

- A **Buffer Creator** processor
 - applies a geometric buffer to a geometry field on the incoming GeoEvent
 - and either:
 - enriches the GeoEvent with a new geometry field representing the buffered result
 - or replaces the geometry of the incoming GeoEvent with the new buffer

SuspectID	S90909
Date	1405176845553
BatteryLevel	High
Distance	0.2
geometry	-117.123..., 36.064...



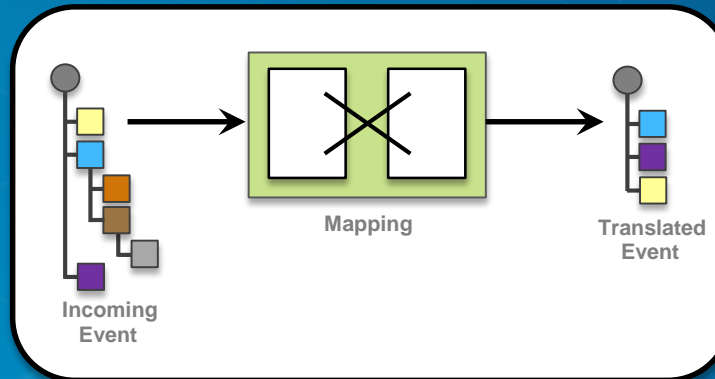
SuspectID	S90909
Date	1405176845553
BatteryLevel	High
Distance	0.2
geometry	-117.123..., 36.064...
buffer	rings" : [[[-116.3175, 33.6703], [-116.3175, 33.6703]...]]

GeoEvent Processing

Adjust the format of a GeoEvent

- A **Field Mapper** processor
 - Translates from one GeoEvent Definition to another
 - Specifying how fields map across the GeoEvent Definitions

SuspectID	J7890
Date	1405176845553
Sensor	2
BatteryLevel	Medium
Latitude	36.064
Longitude	-117.123
Distance	0.01
DurationMin	1.03
SpeedMPH	0.62
CourseDeg	250.0
Geometry	-117.123..., 36.064...
Category	AnkleBraceletGPS



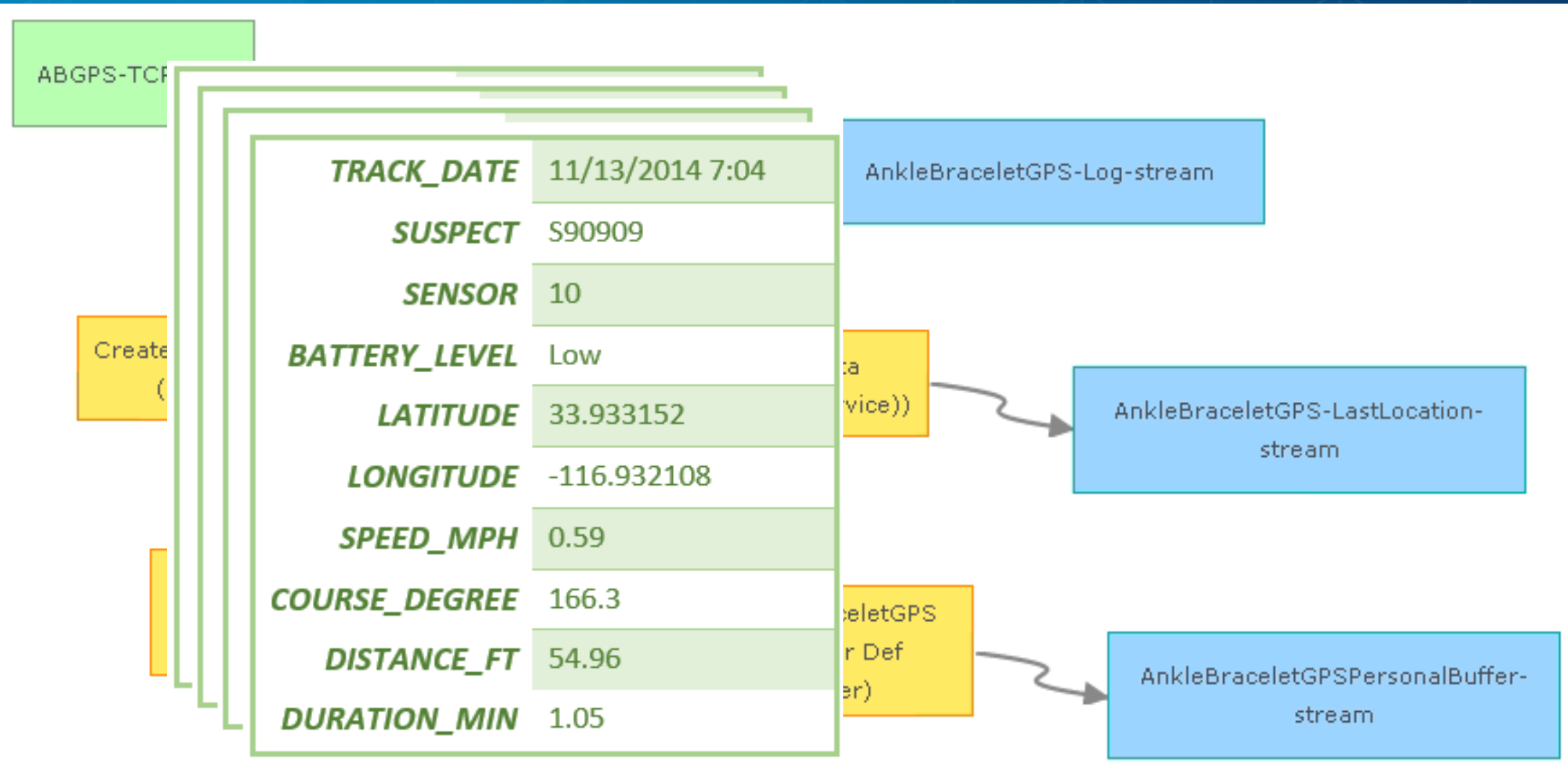
SuspectID	J7890
Date	1405176845553
Geometry	-117.123..., 36.064...
Category	AnkleBraceletGPS

Tracking Parolees and Buffering Location

Field Calculator, Field Enricher, Buffer Creator, Field Mapper

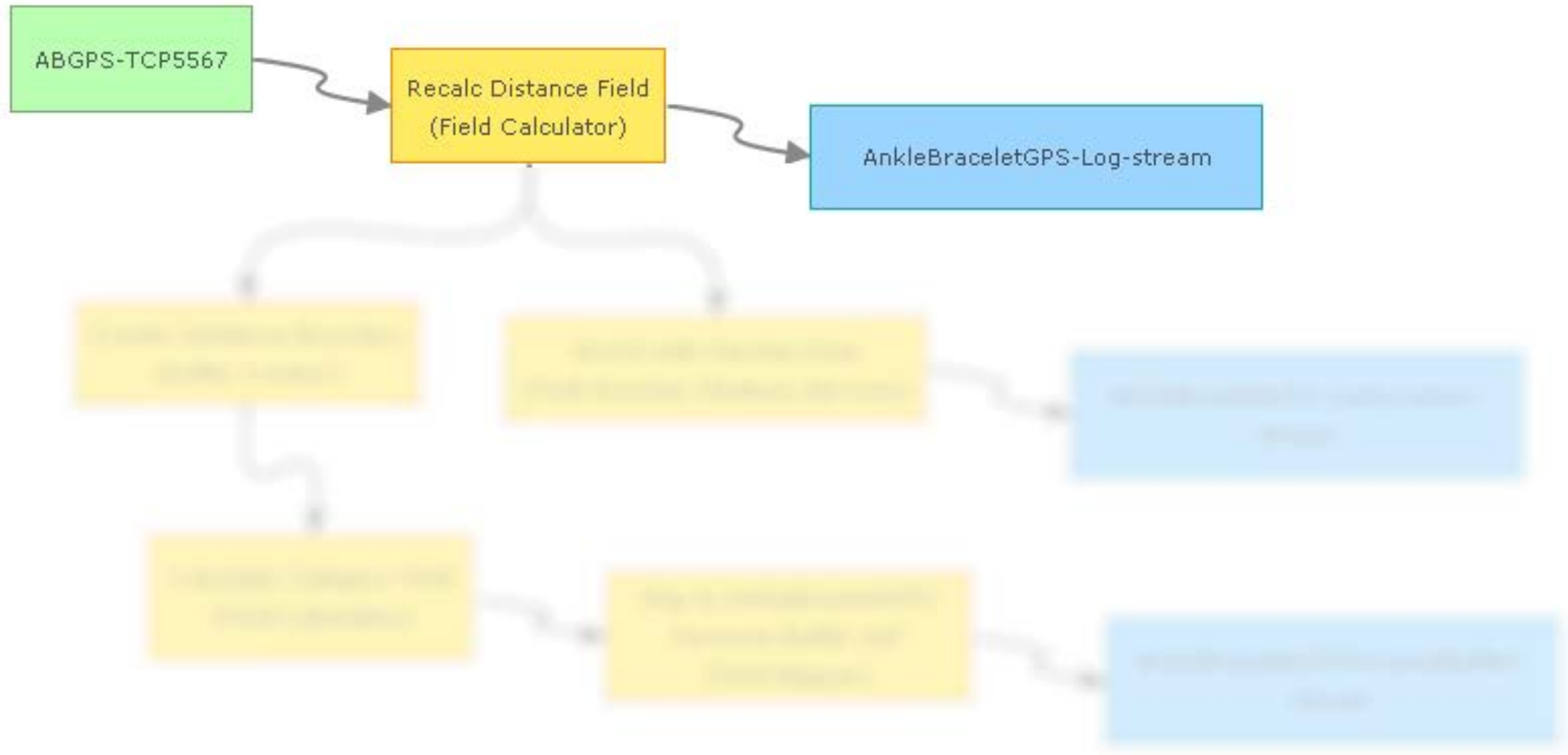
Applying real-time analytics

Perform real-time analytics by defining a GeoEvent Service



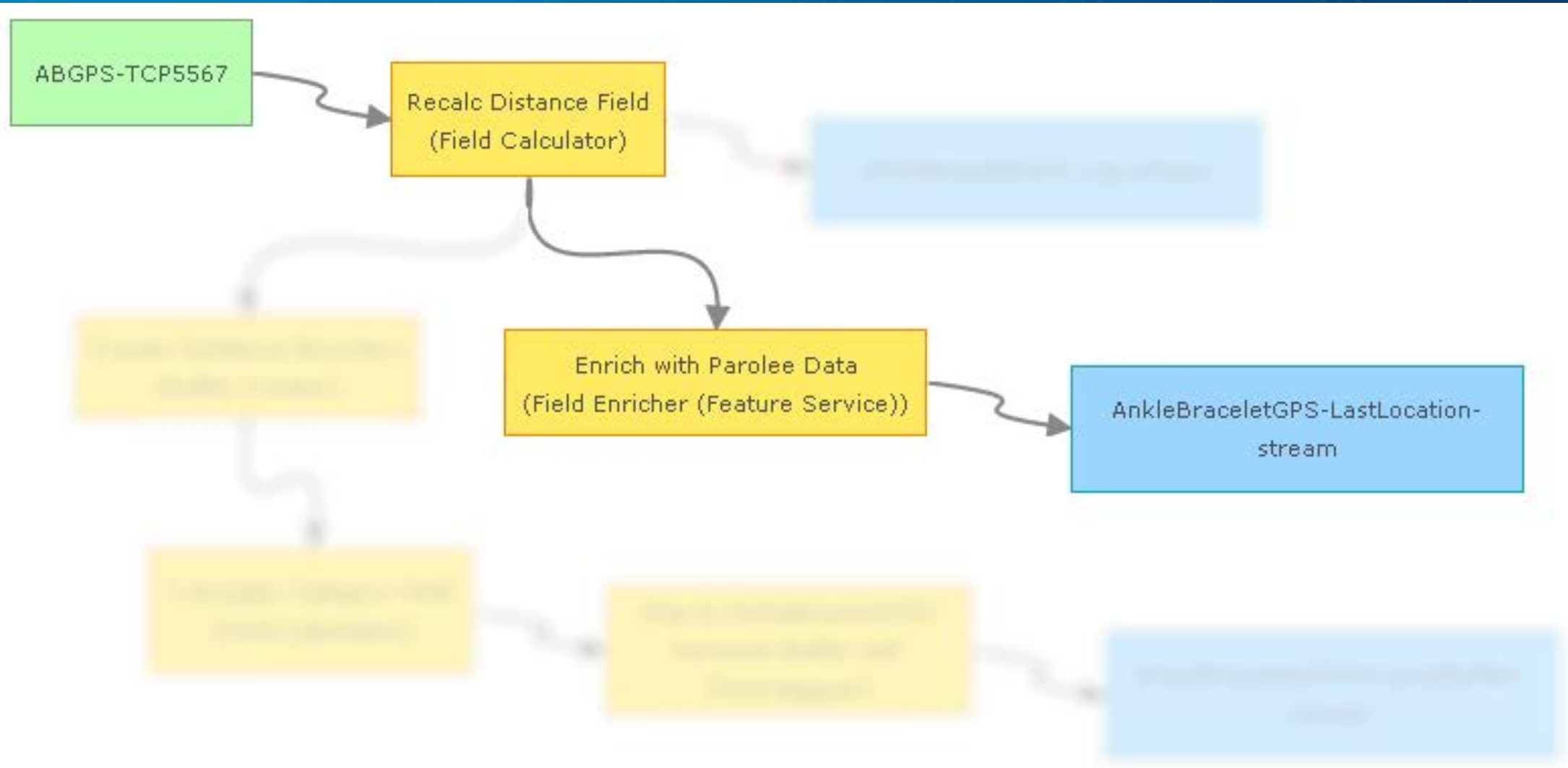
Applying real-time analytics

Perform real-time analytics by defining a GeoEvent Service



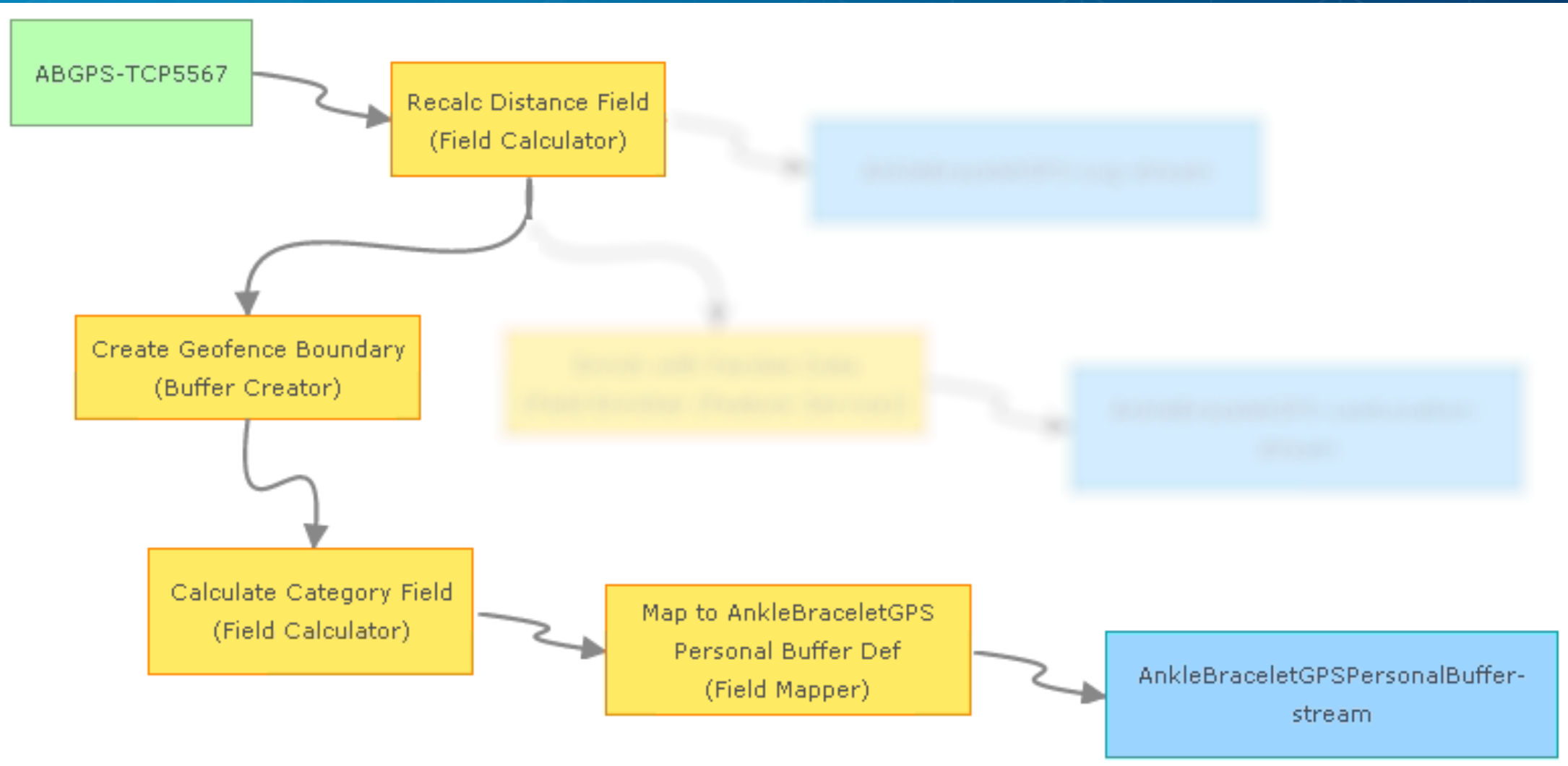
Applying real-time analytics

Perform real-time analytics by defining a GeoEvent Service



Applying real-time analytics

Perform real-time analytics by defining a GeoEvent Service



Video Demo

Tracking Parolees and Buffering Location

Field Calculator, Field Enricher, Buffer Creator, Field Mapper

Parolee Geofencing

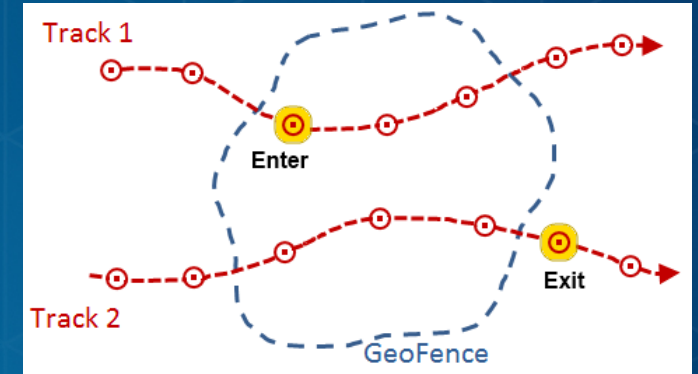
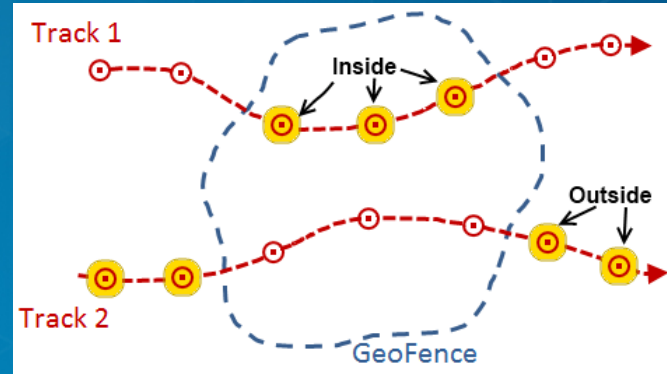
Geofences, Geotagging, Incident Detection and Reverse Geocoding

GeoEvent filtering

Geofencing

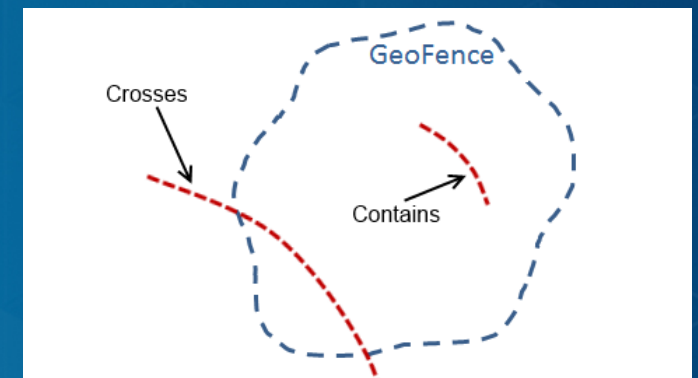
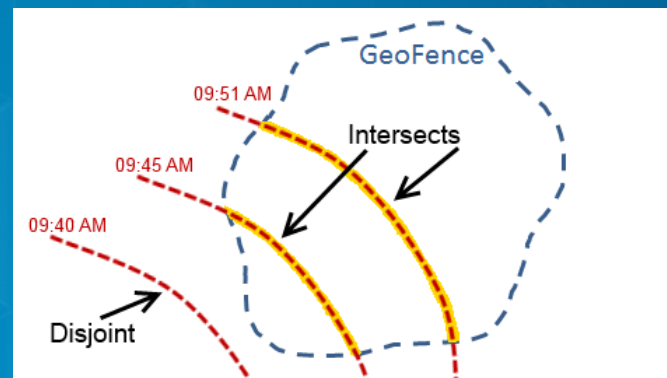
- Spatial operators at 10.2:

inside	outside
enter	exit



- Spatial operators at 10.3 & 10.4:

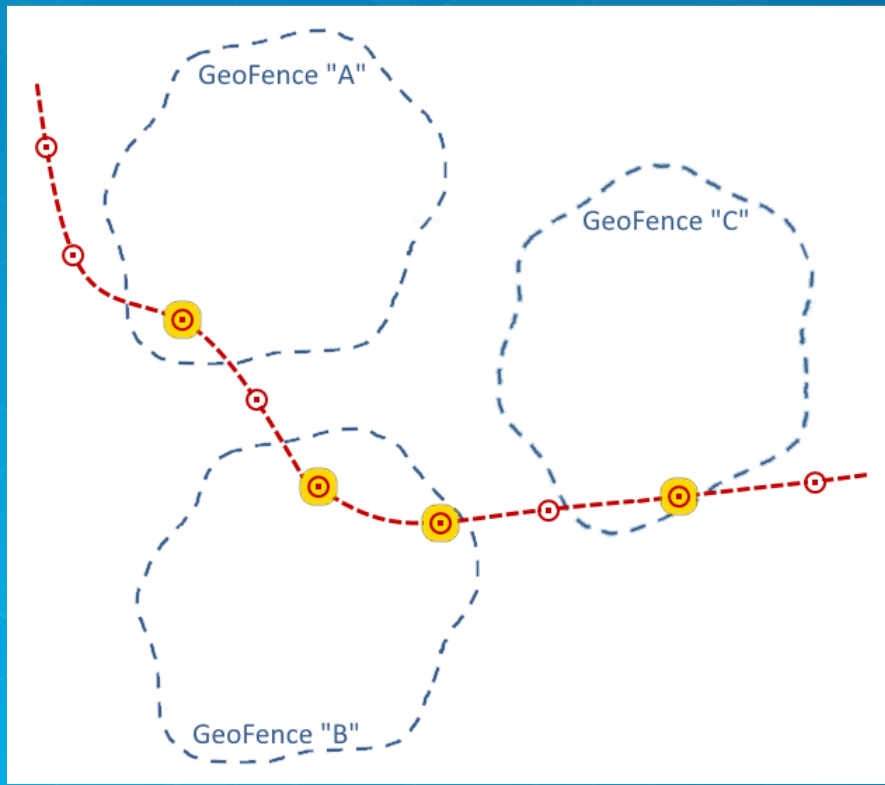
intersect	disjoint
touches	contains
crosses	equals
overlaps	within



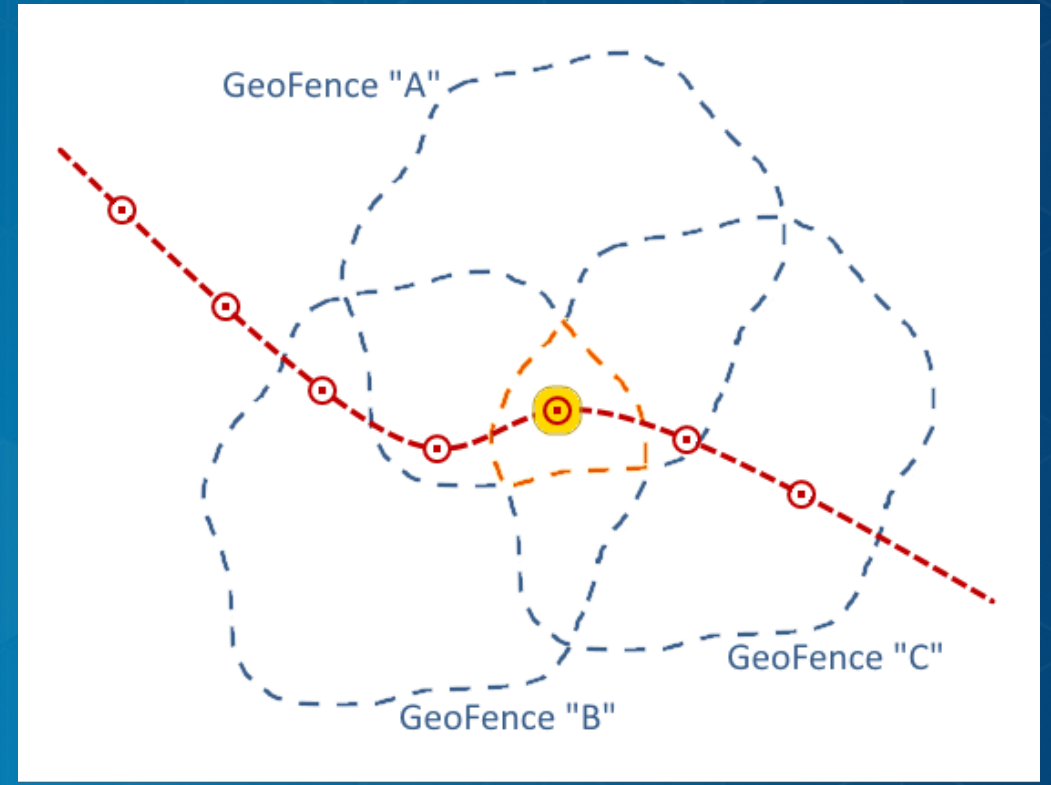
GeoEvent filtering

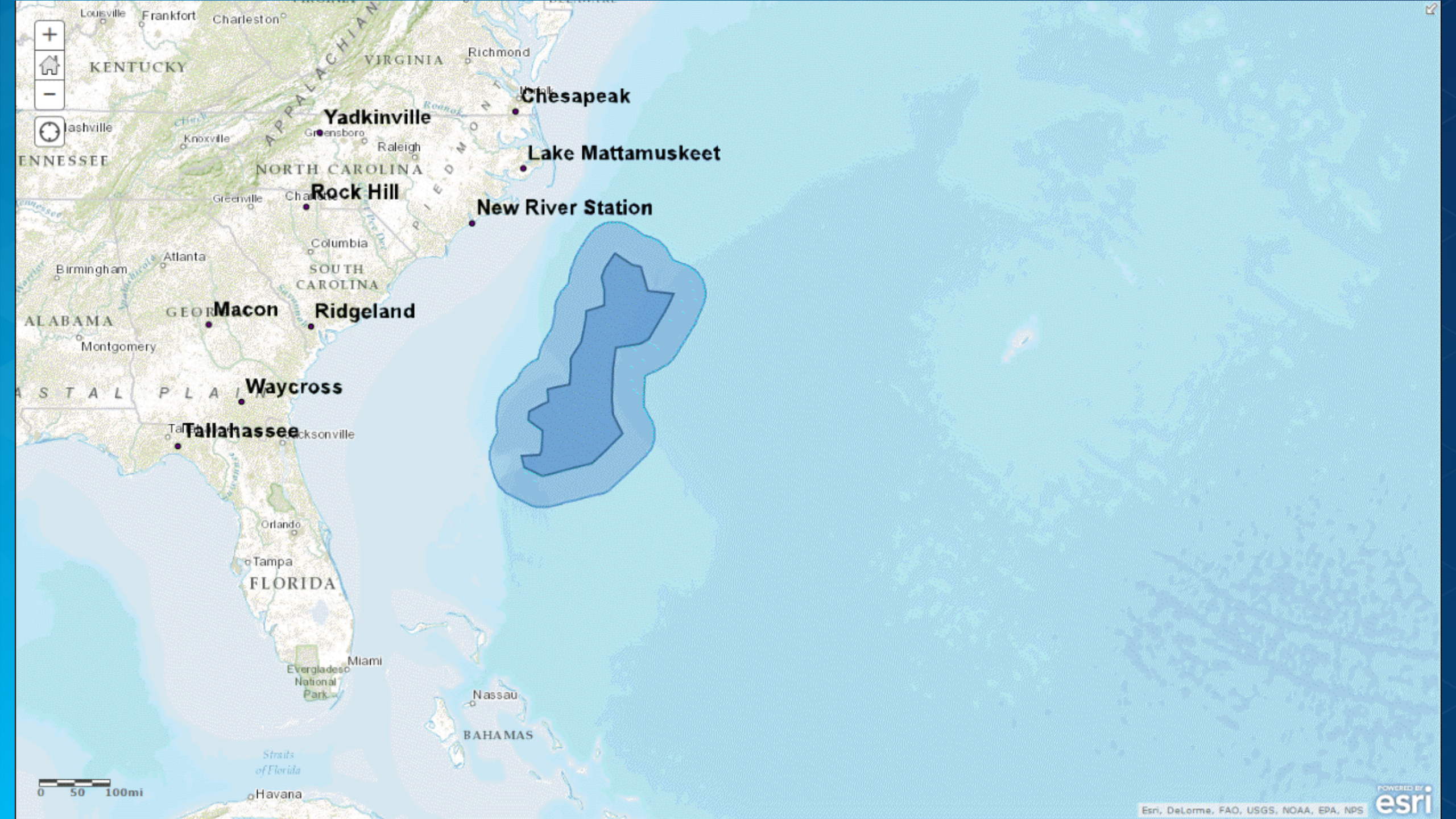
Geofencing scope

- **Geofencing scope: Any or All**
- **Any geofence**



- **All geofences**



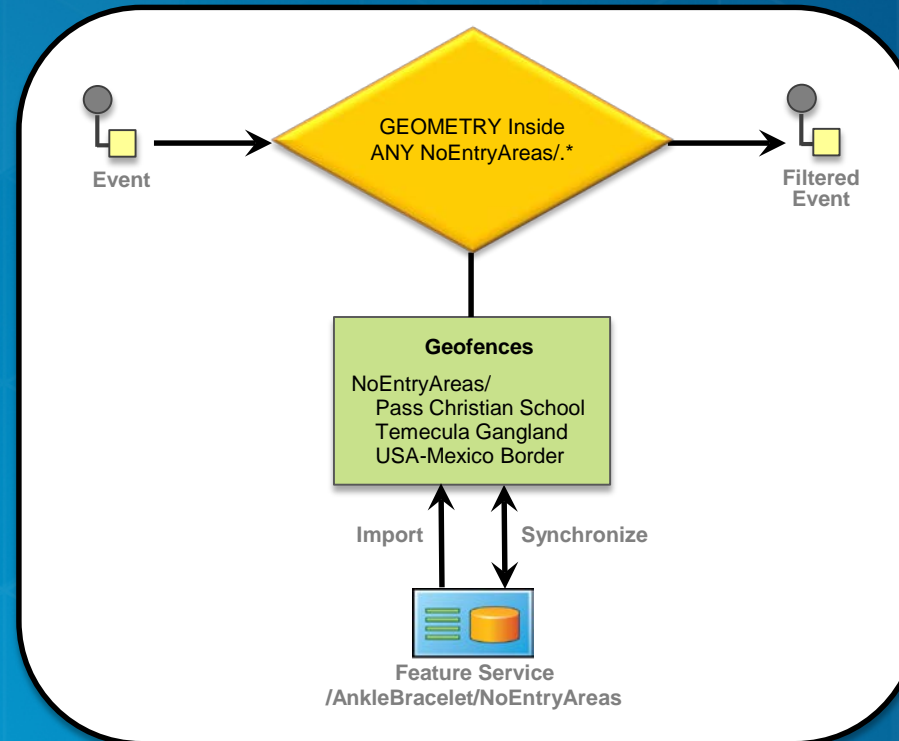


0 50 100mi

GeoEvent filtering

Geofencing

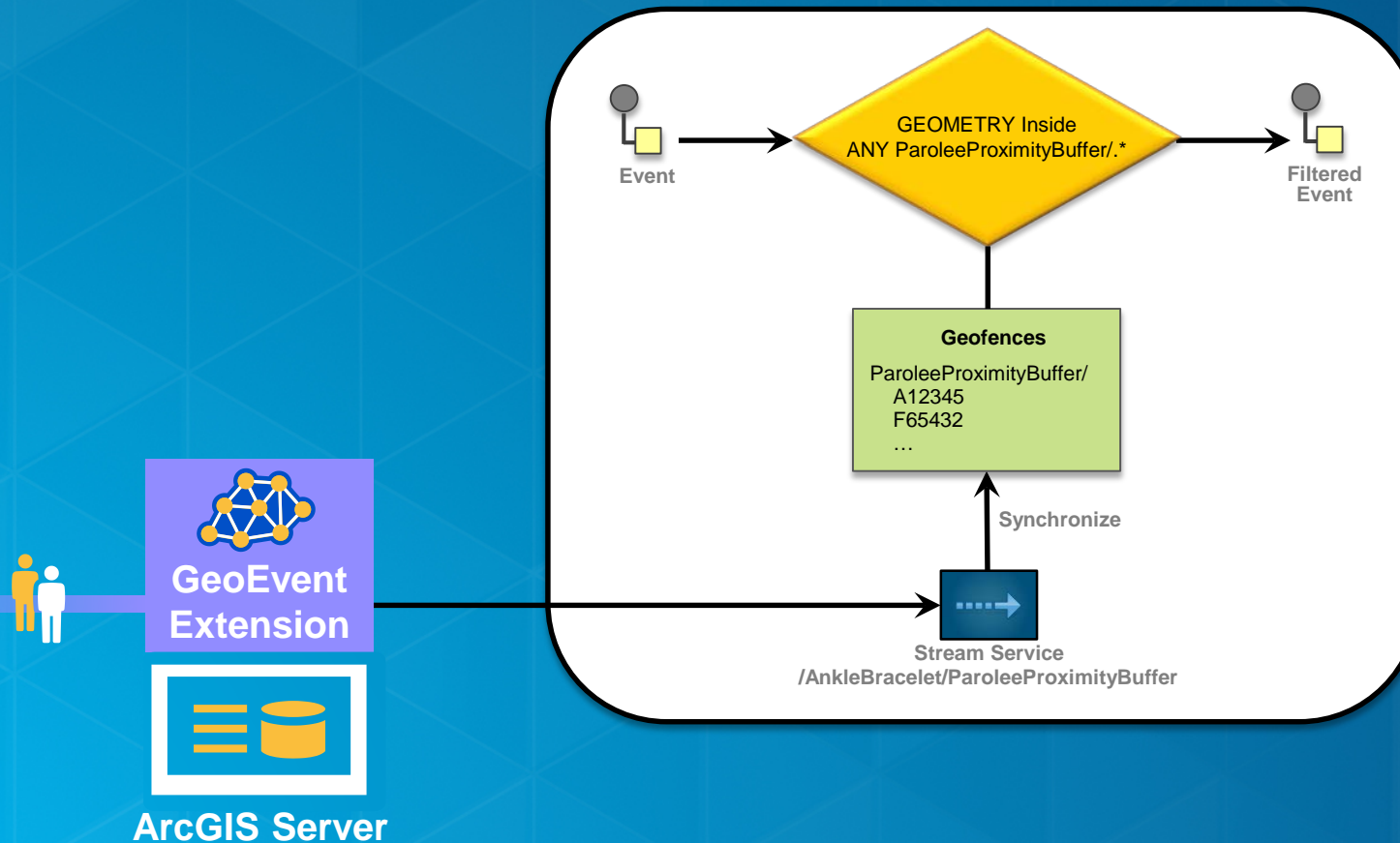
- Import geofences from a feature service – reads once
- Synchronize geofences with a feature service – refreshes periodically



GeoEvent filtering

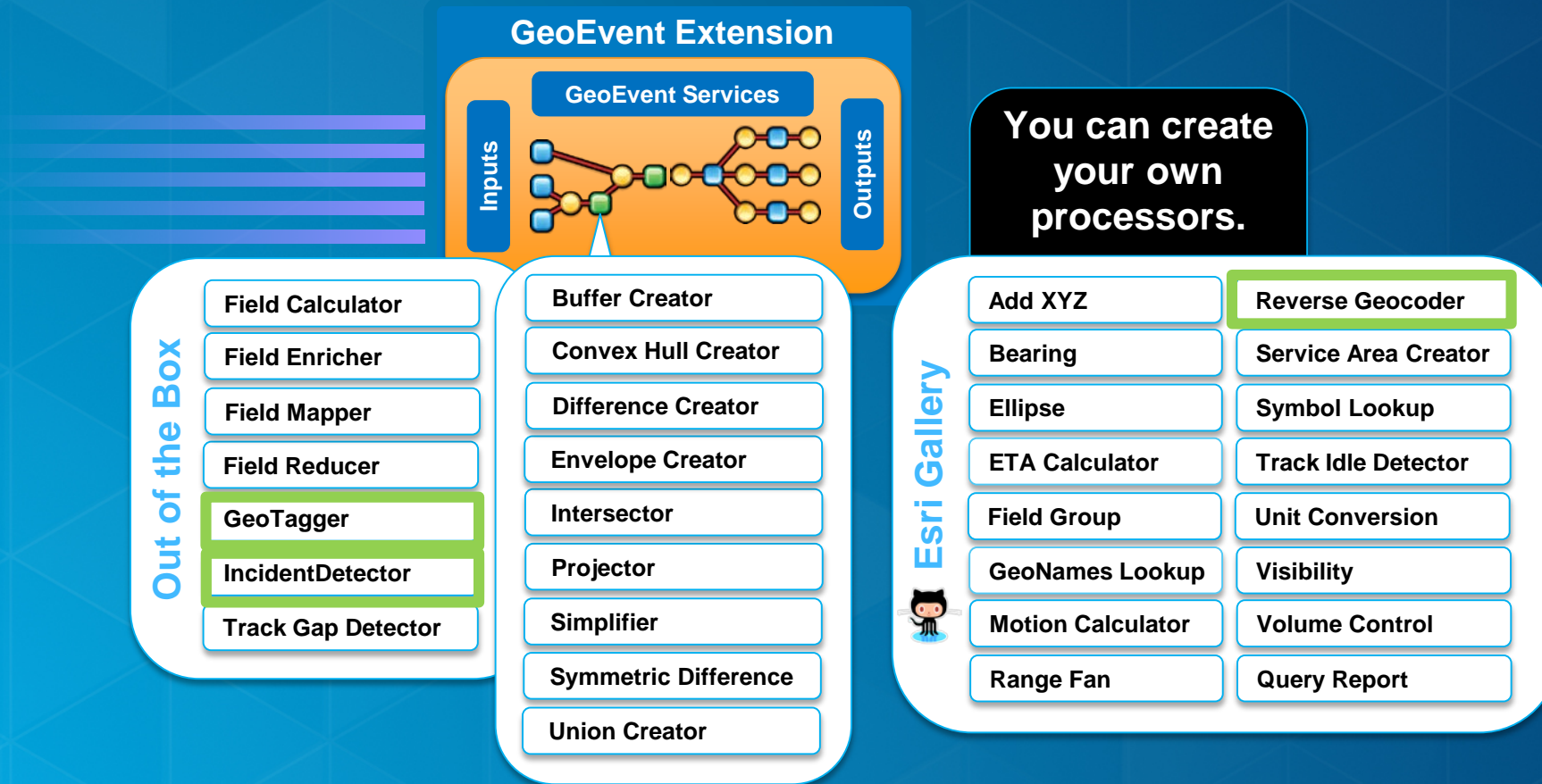
Geofencing

- Synchronize geofences with a stream service – updates continuously



Applying real-time analytics

Perform continuous analytics on GeoEvents as they are received using processors

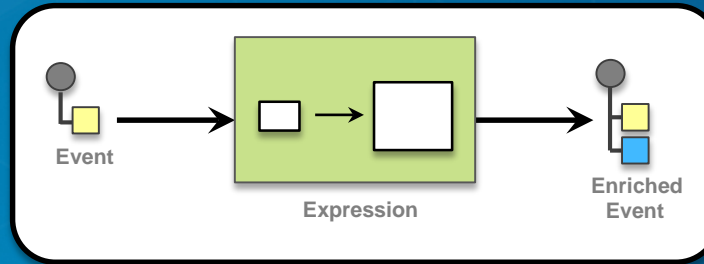


GeoEvent processing

Enrich a GeoEvent with geographic context

- A **GeoTagger** processor
 - uses a spatial expression to tag the event with related geometries.

SuspectID	J7890
Date	1405176845553
Sensor	2
BatteryLevel	Medium
Latitude	36.064
Longitude	-117.123
Distance	0.01
DurationMin	1.03
SpeedMPH	0.62
CourseDeg	250.0
Geometry	-117.123..., 36.064...
Category	AnkleBraceletGPS



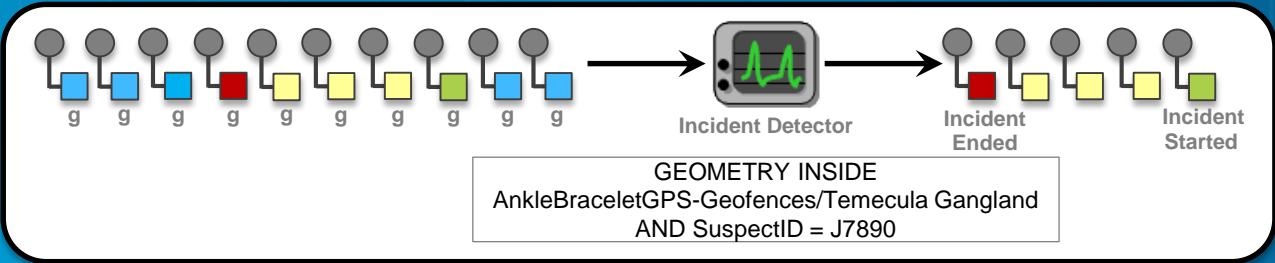
SuspectID	J7890
Date	1405176845553
Sensor	2
BatteryLevel	Medium
Latitude	36.064
Longitude	-117.123
Distance	0.01
DurationMin	1.03
SpeedMPH	0.62
CourseDeg	250.0
Geometry	-117.123..., 36.064...
Category	AnkleBraceletGPS
IsInside	Temecula gangland

GeoEvent processing

Notify about a pattern of interest

- An Incident Detector Processor

- creates an Incident upon an opening expression being met,
- maintains state for the duration of an incident,
- closes the incident based on a closing expression, or expiration.



SuspectID	J7890
Date	1405176935553
BatteryLevel	Medium
Distance	0.01
DurationMin	1.03
SpeedMPH	0.62
Geometry	-117.1....., 36.0.....

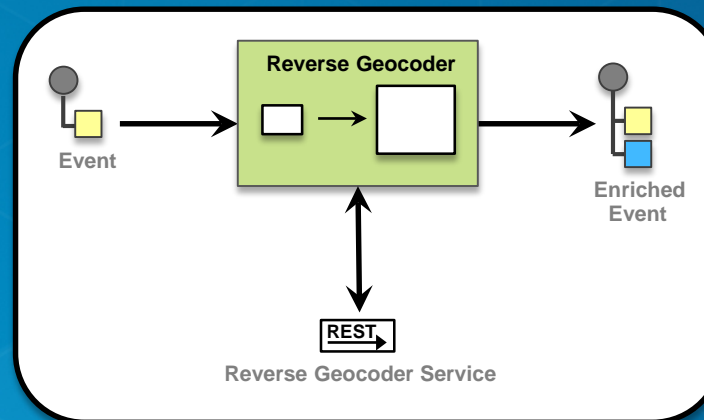
id	c982db54-...-3bbb61211eb6
name	Geofence violation
type	Cumulative
status	Ended
alertType	Warning
openCondition	(INSIDE(AnkleBraceletGPS/Temecula gangland) AND (SuspectID = J7890))
closeCondition	
description	Ended at 7/12/14 10:54 AM and lasted for 40 seconds
timestamp	1405176905553
definitionName	incident
definitionOwner	com.esri.ges.processor/Incident Detector/10.3.0
trackId	J7890
geometry	-117.123..., 36.064...
duration	40000
dismissed	false
assignedTo	
note	

GeoEvent processing

Enrich a GeoEvent with the nearest street address

- A **Reverse Geocoder** processor
 - Uses a point geometry on the incoming GeoEvent to perform a reverse geocode
 - and enriches the GeoEvent with new field(s) representing matched address.

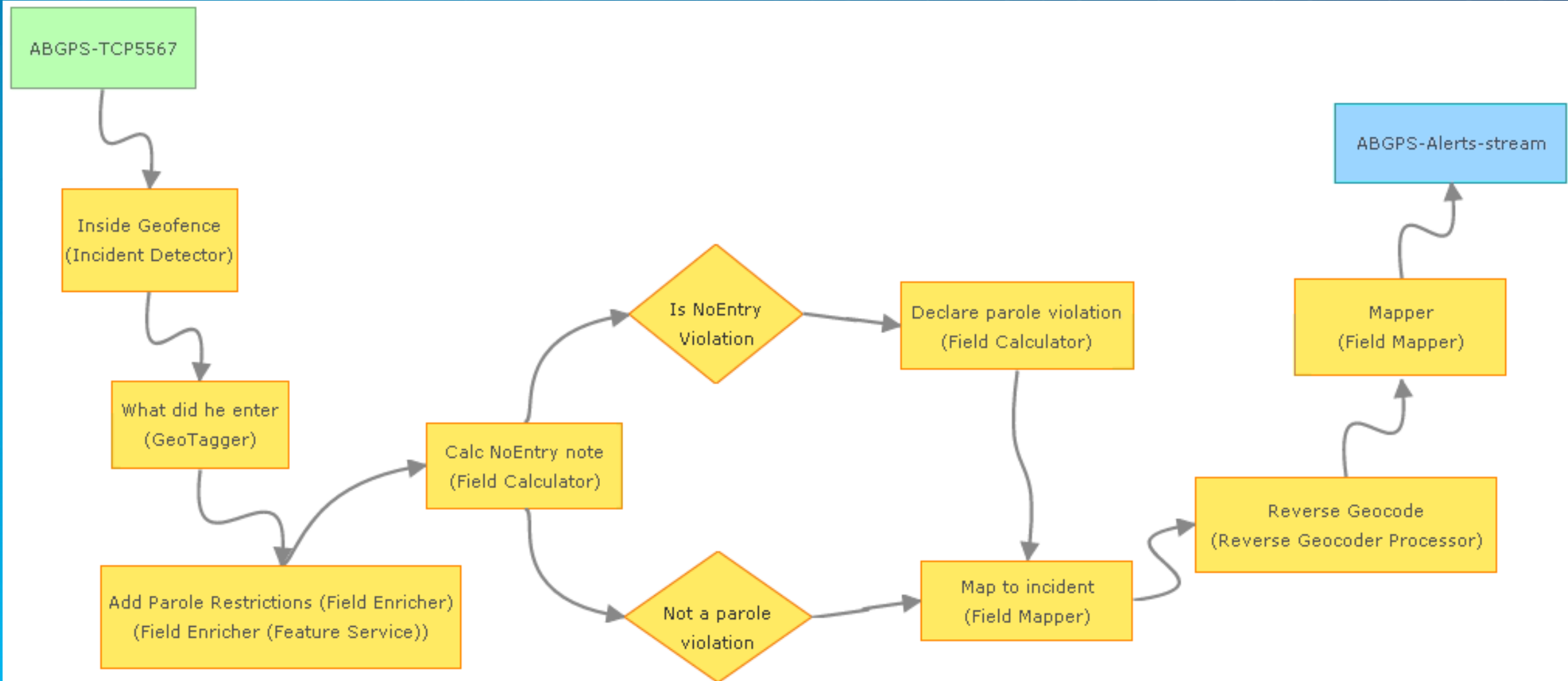
SuspectID	J7890
Date	1405176845553
Sensor	2
BatteryLevel	Medium
SpeedMPH	1.79
Geometry	-116.97..., 33.98...



SuspectID	J7890
Date	1405176845553
Sensor	2
BatteryLevel	Medium
SpeedMPH	0.01
Geometry	-116.97..., 33.98...
Address	39583 Avenida Sonrisa
Neighborhood	
City	Beaumont
Subregion	
Region	California
Postal	92223
PostalExt	
CountryCode	USA
Match_addr	39583 Avenida Sonrisa, Beaumont, California, 92223
Loc_name	USA.PointAddress

GeoEvent Filtering

Enriching events to determine areas a tracked felon is not allowed to enter



Video Demo

Parolee Geofencing

Geofencing, Geotagging, Reverse Geocoding

Meet up Detection and Alerting

Dynamic Geofences and Incident Detection

Video Demo

Parolee Meetup Detection and Geotagging

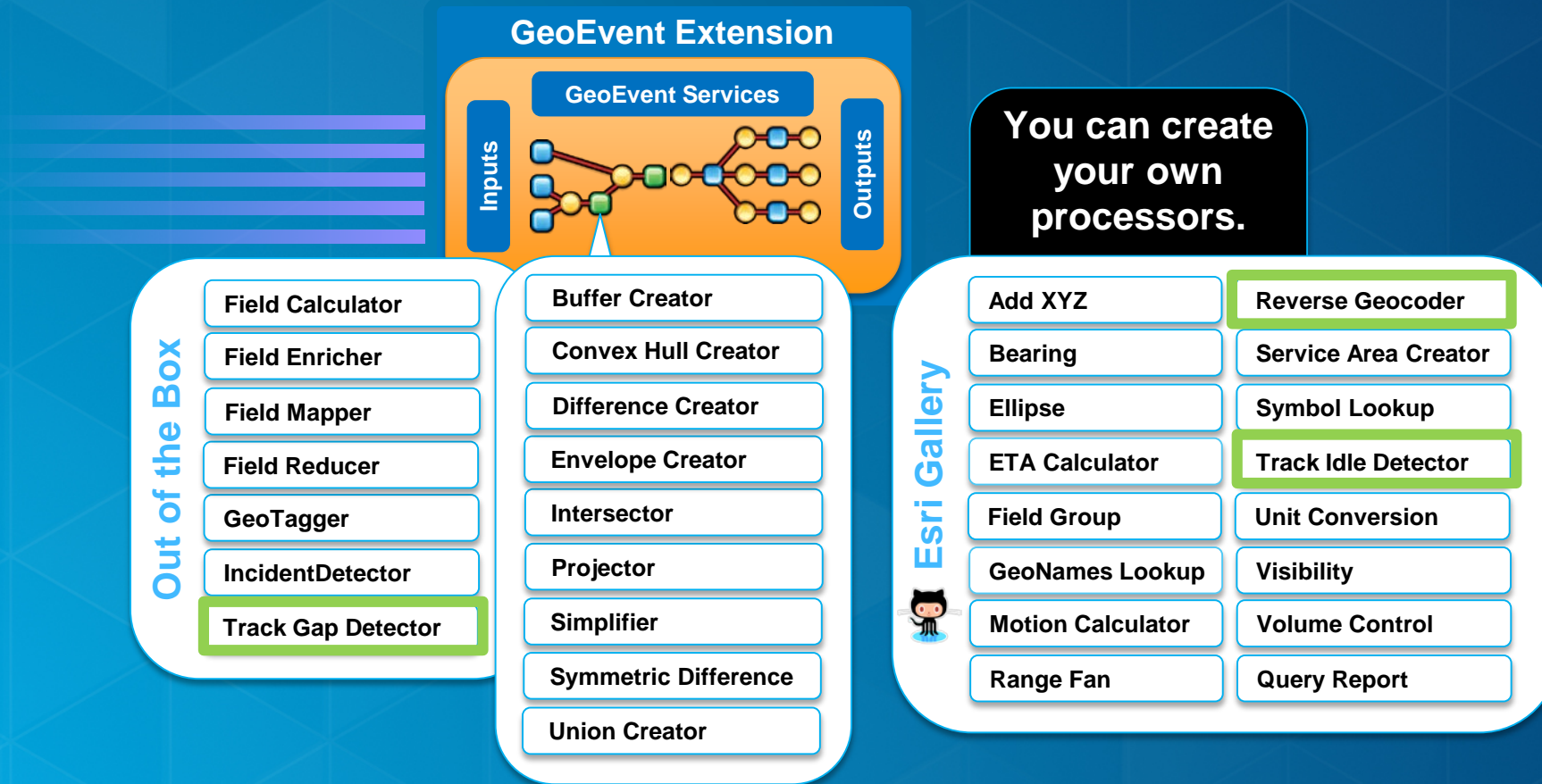
Geofencing, Incident Detection, Geotagging, Filtering,
Reverse Geocoding

Failure to Report and Loitering

Track Gap Detector, Track Idle Detector, Reverse Geocoder

Applying real-time analytics

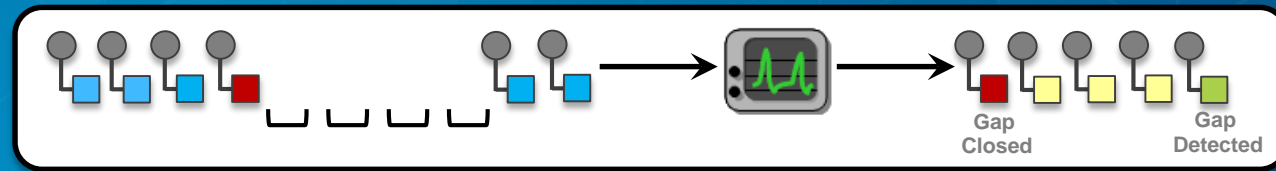
Perform continuous analytics on GeoEvents as they are received using processors



GeoEvent processing

Notify about the absence of events

- A **Track Gap Detector** processor
 - Detects the absence of events and alerts about the situation.



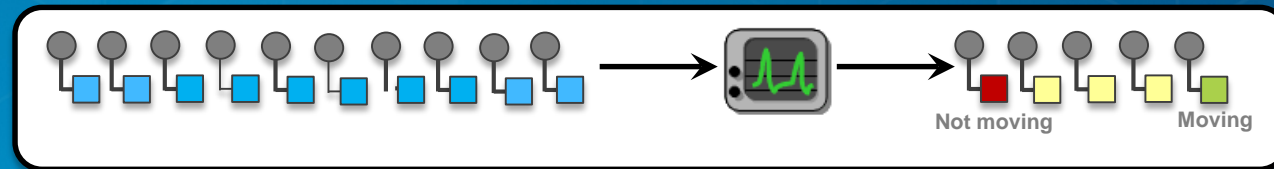
SuspectID	V10987
Date	1405176945553
Geometry	-117.123..., 36.064...

trackId	V10987
gap	false
lastReceived	1405176915553
geometry	-117.123..., 36.064...

GeoEvent processing

Notify about the persistence of events at the same location

- A **Track Idle Detector** processor
 - Detects lack of expected movement and alerts about the situation.

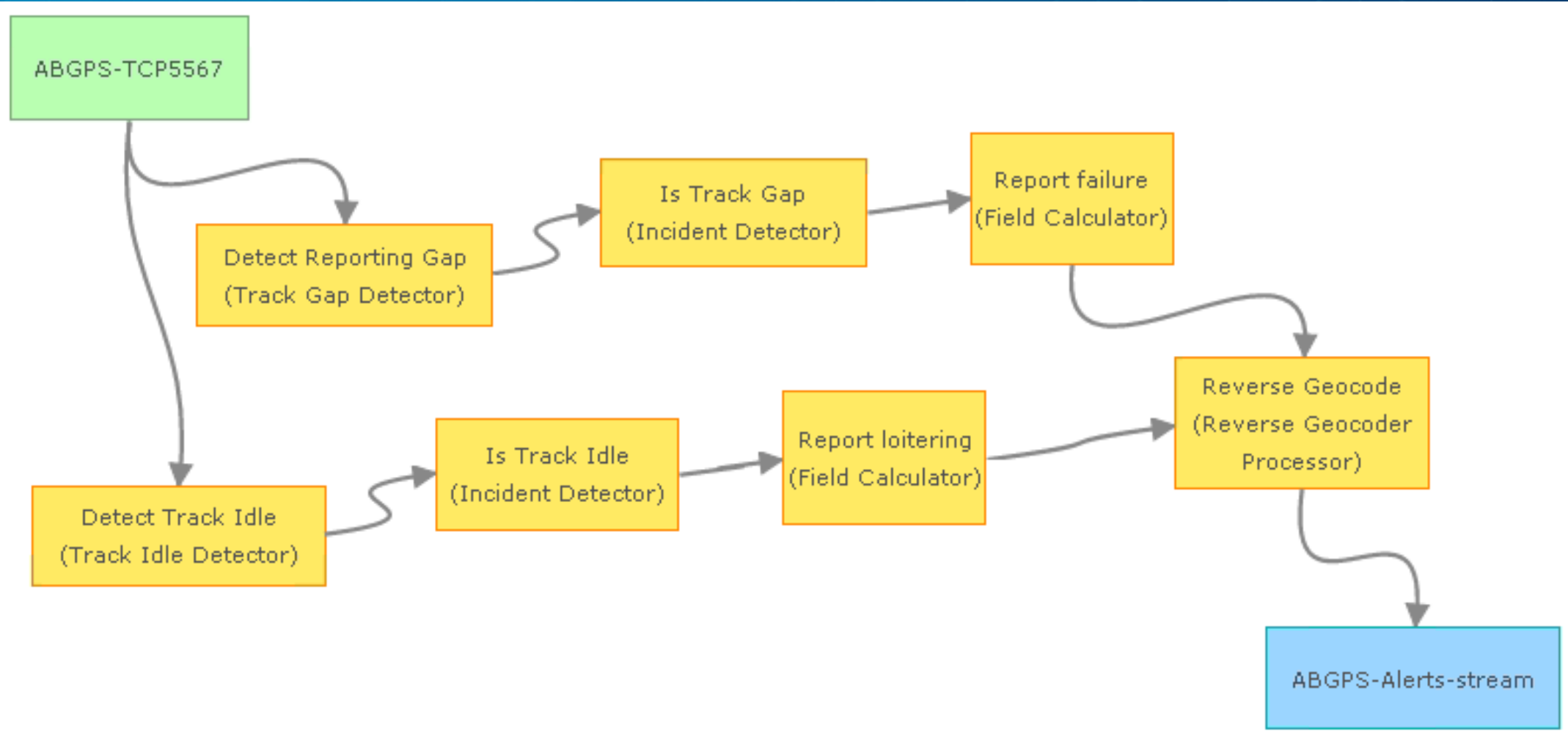


SuspectID	V10987
Date	1405176945553
Geometry	-117.123..., 36.064...

trackId	V10987
idle	true
lastReceived	1405176915553
geometry	-117.123..., 36.064...

Applying real-time analytics

Detect when a parolee hasn't moved from an area or position reports are no longer being received



Video Demo

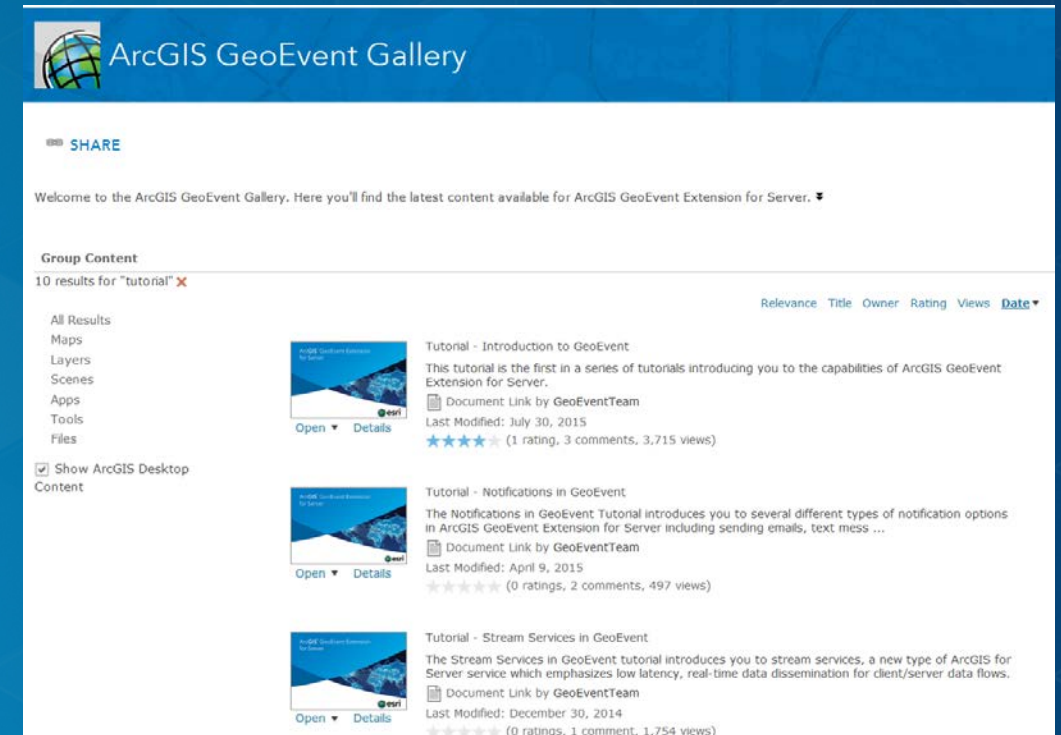
Failure to Report and Loitering

Track Gap Detector, Track Idle Detector, Reverse Geocoder

Applying real-time analytics

Summary

- ArcGIS is a dynamic platform that enables continuous analytics and real-time visualization for better understanding of our world.
- The ArcGIS GeoEvent Extension for Server allows you to:
 - know what is happening, as it happens
 - react and make smarter decisions faster
 - be notified when interesting events occur
- To learn more:
 - See the tutorials:
‘ArcGIS GeoEvent Gallery’
 - <http://arcg.is/13HRIFJ>



The screenshot displays the ArcGIS GeoEvent Gallery website. At the top, there is a blue header with the ArcGIS logo and the text "ArcGIS GeoEvent Gallery". Below the header, a white banner contains a "SHARE" button. A welcome message states: "Welcome to the ArcGIS GeoEvent Gallery. Here you'll find the latest content available for ArcGIS GeoEvent Extension for Server." Below this, a section titled "Group Content" shows "10 results for 'tutorial'". A sidebar on the left lists navigation options: All Results, Maps, Layers, Scenes, Apps, Tools, and Files. The main content area lists three tutorials, each with a thumbnail image, title, description, document link, last modified date, and rating/view statistics.

Thumbnail	Title	Description	Document Link	Last Modified	Rating/Views
	Tutorial - Introduction to GeoEvent	This tutorial is the first in a series of tutorials introducing you to the capabilities of ArcGIS GeoEvent Extension for Server.	Document Link by GeoEventTeam	Last Modified: July 30, 2015	★★★★★ (1 rating, 3 comments, 3,715 views)
	Tutorial - Notifications in GeoEvent	The Notifications in GeoEvent Tutorial introduces you to several different types of notification options in ArcGIS GeoEvent Extension for Server including sending emails, text mess ...	Document Link by GeoEventTeam	Last Modified: April 9, 2015	★★★★★ (0 ratings, 2 comments, 497 views)
	Tutorial - Stream Services in GeoEvent	The Stream Services in GeoEvent tutorial introduces you to stream services, a new type of ArcGIS for Server service which emphasizes low latency, real-time data dissemination for client/server data flows.	Document Link by GeoEventTeam	Last Modified: December 30, 2014	★★★★★ (0 ratings, 1 comment, 1,754 views)



Thank you!

Mark Bramer

mbramer@esri.com