

Agenda

- Introduction
- Solution Offering
- What's Next
- Your Feedback



ArcGIS as a Platform

Simple, Open, and Configurable



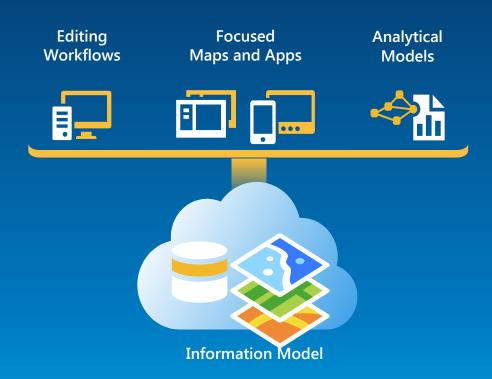
Available Across Your Organization

Transforming the Role of GIS

ArcGIS for State and Local Government

Esri solutions for government customers

- Series of useful maps and apps focused on government work
 - Configurable and extensible
 - Freely available and fully supported
- Community of users
 - Best Practices / Implementation Support
- Network of Esri Services and Partner offerings
 - Help users implement, sustain and enhance



ArcGIS for State and Local Government

Our mission is to help you.....

- Deliver maps and applications quickly throughout your organization
- Stay current with future releases / avoid legacy technology
- Deploy a geospatial platform that can be leveraged by many
- Leverage the collective knowledge of the entire community
- And do this with....less staff, budget, and technical expertise

Land Records Maps and Apps

Constituent Engagement

Tax Address Viewer

Floodplain Inquiry

Public Notification

Value Analysis

Value Analysis Dashboard

Photo Survey (Aug 2015)

Tax Reverted Property

Maintain Assessment Roll

Tax Address Editing

Deed Drafter

Tax Map Book

Public Land Survey Editing

Geo-enable Assessment and Tax Office


Model ArcGIS Online Organization

Community Addresss

Standard integration patterns (CAMA, Tax Receivables, etc.)

Community Addresses How does it come to life?

Authoritative Address data from data custodians



Leverages Esri's Address data management solution...and supports other data management workflows

Community Contributor Workflow

Ex. City to County, County to State

Step 1 : Configure Tool



- Single Input Address Layer
- Local FIPS code
- Fields to be mapped
- AGOL credentials
- Save settings (for future runs)

Step 2: Run Tool



- Run Manually Ad-Hoc
- Schedule

Community Aggregator Workflow

Ex. County/State performs aggregation

Step 1 : Configure Field Mapper



- Single Input Address Layer
- Local FIPS code
- Fields to be mapped
- Save settings (for future runs)





- Multiple Input Address Layers
- Save Settings (for future runs)

Step 3: Run Tools





It's a Process

Continuously Evolving Solution Offering

- Photo Survey (Aug 2015)
- Land Bank
- Real Estate / Comparable Viewer
- Next Generation Tax Parcel Viewer
- Appraisal / Assessment Maps
- Community Control

...as we expand community engagement and develop partner and professional service offerings

Closing

- Deliver a "land records GIS" that enables success
 - Easier to deploy and sustain
- Evolve and grow the collection of apps
- Develop a community of users
- Provide a platform for partners to deploy their solutions

Thank you...



http://solutions.arcgis.com



http://meetup.com/ArcGIS-for-Local-Government/ http://meetup.com/ArcGIS-for-State-Government/



@ArcGISLocalGov @ArcGISStateGov

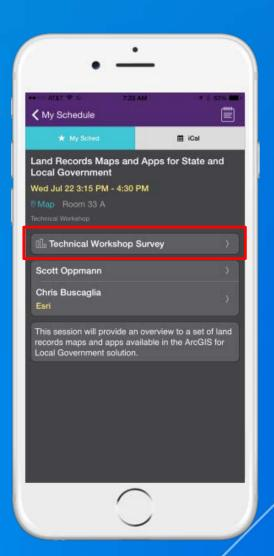


http://esri.github.com

Please fill out the session survey:

Mobile – Esri Events UC mobile app

Paper – Pick up and place in drop box





Understanding our world.