

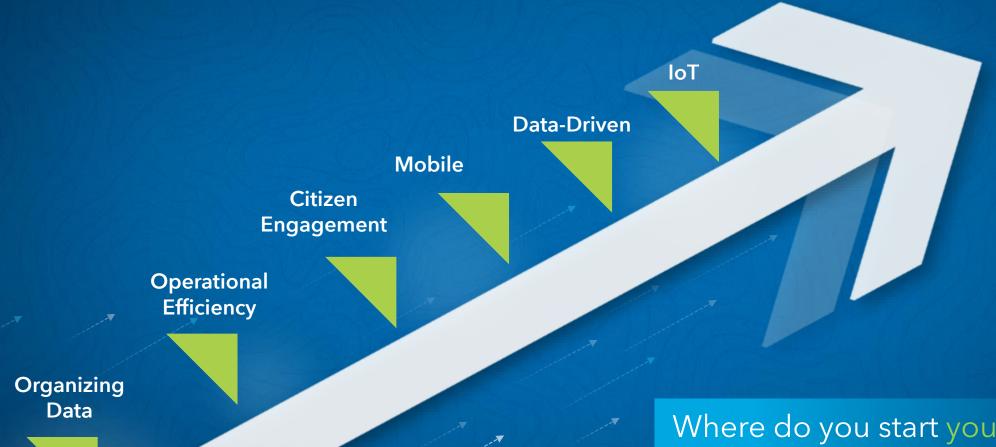
What is a Smart Community?



The Hub Concept Sets the Foundation Transportation CITY LEADERS Social Services Public Safety Facilities **CITZENS** Infrastructure CITY STAFF Electronics Land Management **ACADEMIA** START-UPS

Strategy is the first step.

A Path to a Smart Community

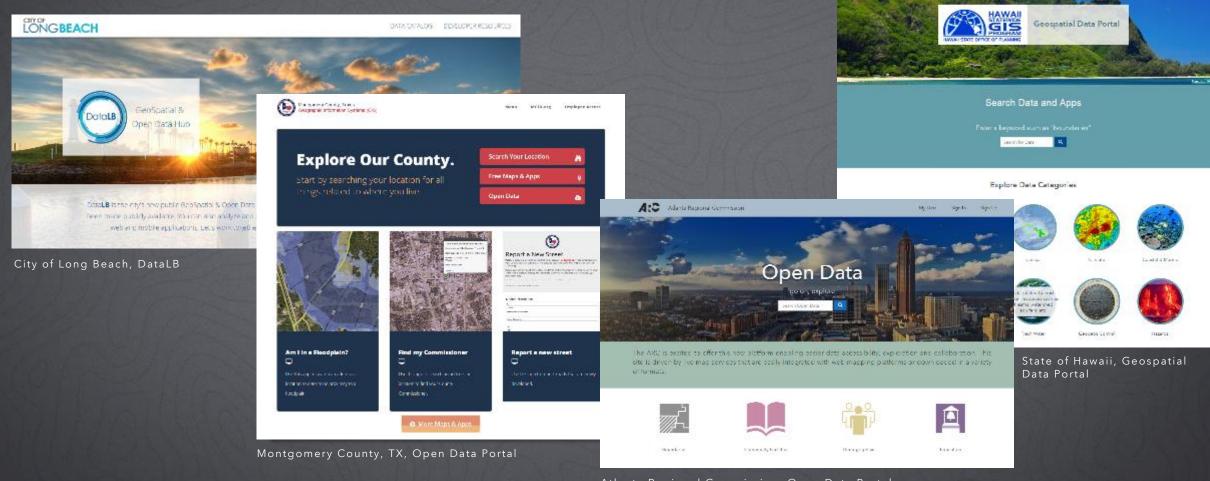


Where do you start your journey?

ORGANIZING DATA

ORGANIZING DATA

Inward-looking and Outward-facing Approaches



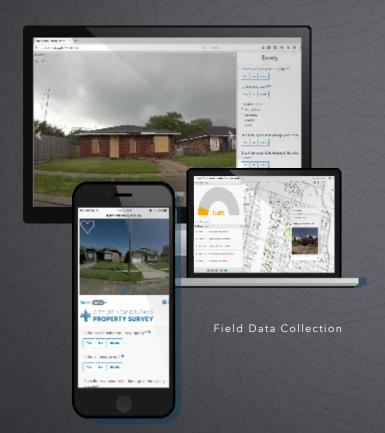
Atlanta Regional Commission, Open Data Portal

Hawaii Statewice GIS Program

Operational Efficiency

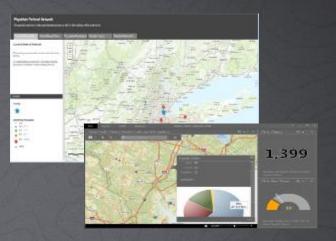
Operational Efficiencies

Improve Internal Workflows





Maintain Data and Analyze Information



Operations Dashboards

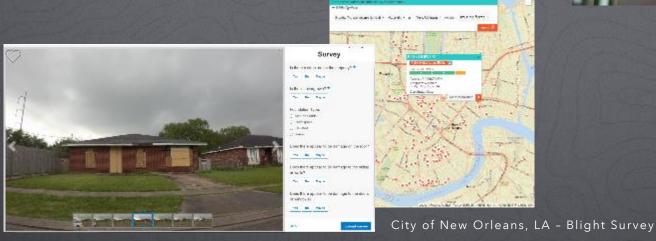
CITIZEN ENGAGEMENT

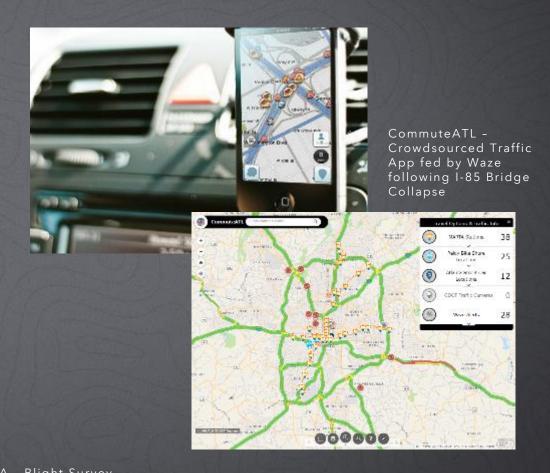
CITIZEN ENGAGEMENT

Finding things for people to rally behind for quick wins.



City of Long Beach, CA - Crowdsourcing Noise Complaints





MOBILE

MOBILE

Collecting data for improved operational efficiencies



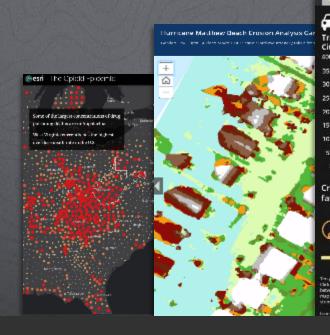


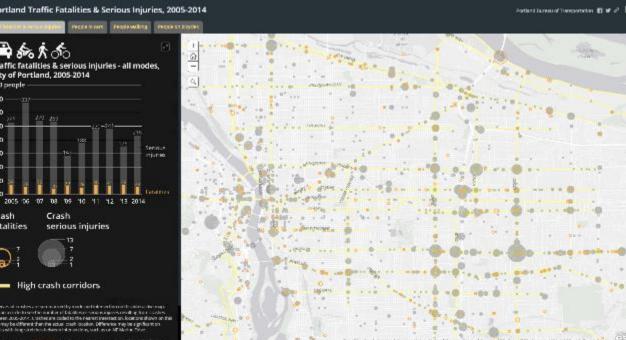
MAKE DATA-DRIVEN DECISIONS

DATA-DRIVEN DECISIONS

Leading to better government

- Driven by open data and supplemented by crowdsourced data
- · Acting on actionable intelligence in real-time
- Dashboards and reports
- Iterative policy making





SET THE FOUNDATION FOR IOT

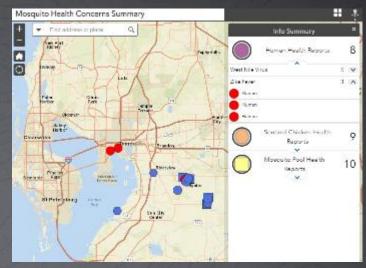


SET THE FOUNDATION FOR IOT

Ensure all of your systems are interconnected

 Start with major workflows and enable them for real-time operations





Hillsborough County, FL - Zika Virus Tracking





Christopher Thomas

Director of Government Markets

@GIS_Advocate

cthomas@esri.com

in christopherthomasesri

We have a series of resources:

- ArcGIS for State & Local Government Solutions
- ArcGIS Hub
- esri.com/smart communities

