

Esri and Military Symbology

Support for Military Symbol Standards over the Long Term

- MIL-STD-2525
- APP-6





Military Features (ArcMap)

Military Overlay Editor (MOLE)

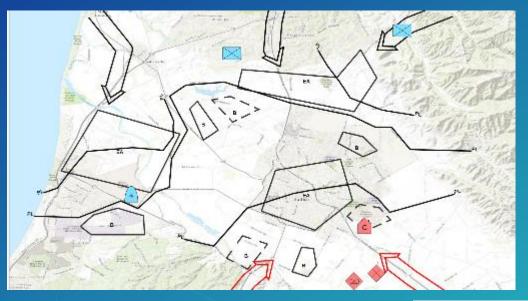
Military Symbol Editor

Create military symbols in ArcGIS Pro

Customize your symbology with symbol

and label components





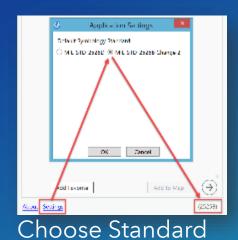
Curate your list of symbols using Favorites and share them out

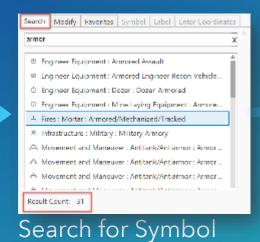


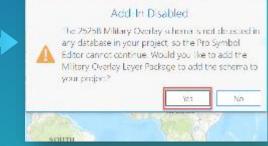
Add symbols to the map and build your overlay



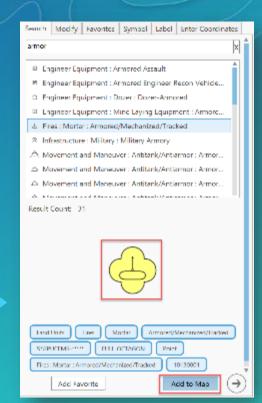
Getting Started





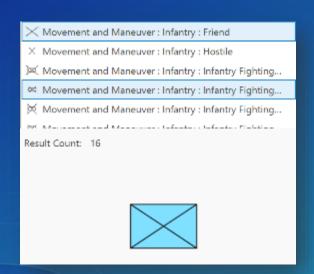


Enable Add-In

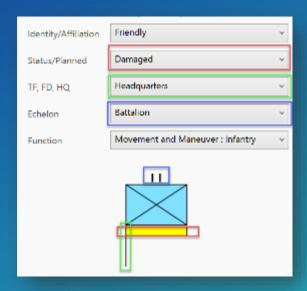


Add Symbol to Map

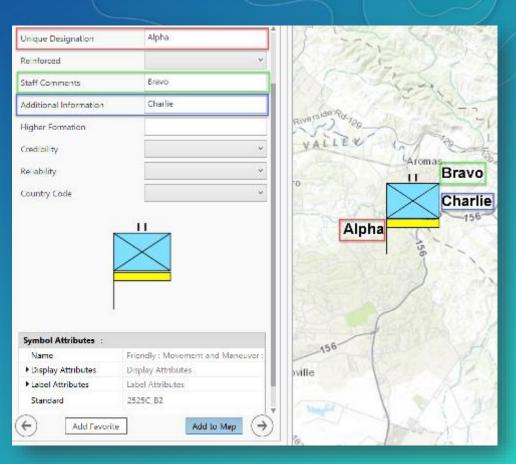
Create Symbols



Search for a Symbol



Add Symbol Components



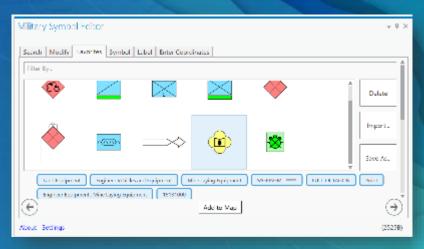
Add Label Components

Add to Map

Managing and Editing Symbols



Add symbols to the map at specific coordinate locations



Curate your symbols with favorites and save them as feature templates



Modify symbols from selection

Publish your Overlay - Map/Tile Service Using Military Overlay to view in the web

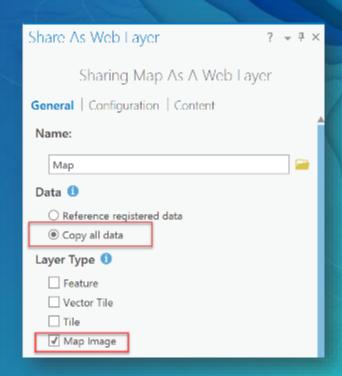


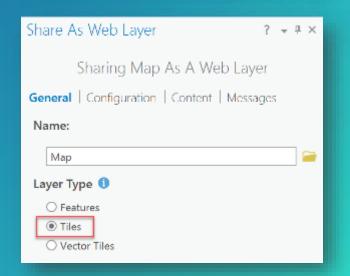
Sharing to ArcGIS Enterprise





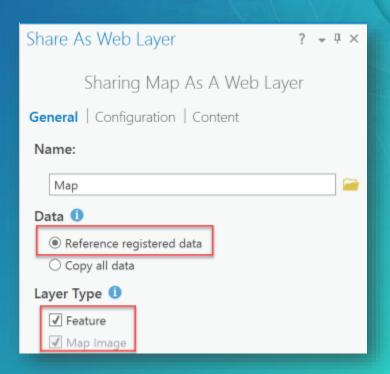
Sharing to ArcGIS Online





Publish your Overlay – Feature Service Using Military Overlay to view in the web





Create Symbols and Share Overlays

