



portals

ArcGISSM Online

ArcGIS® Enterprise

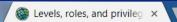
Users

Levels





- Roles
 - Viewer
 - -\ User
 - Publisher
 - Administrator





C ☆ (i) doc.arcgis.com/en/arcgis-online/reference/roles.htm





Reference / General / Levels, roles, and privileges

Back to Top

The following table shows the privileges defined for each of the default roles.

Privilege	Default role			
	Viewer	User	Publisher	Administrator
Use maps and apps	✓	✓	✓	✓
Use geosearch	✓	✓	✓	✓
Use demographics	✓	✓	✓	✓
Use elevation analysis	✓	✓	✓	✓
Use geocoding	✓	✓	✓	✓
Use network analysis	✓	✓	✓	✓
Join groups without item update capability	√	✓	✓	✓
Join groups with item update capability		✓	✓	✓
Use subscriber content		✓	✓	✓
Use spatial analysis		✓	✓	✓
Use GeoEnrichment		✓	✓	✓
Create content		✓	✓	✓
Share maps, apps, and scenes		✓	✓	✓
Create groups		✓	✓	✓
Edit features		✓	✓	✓

Apps



Apps for the field



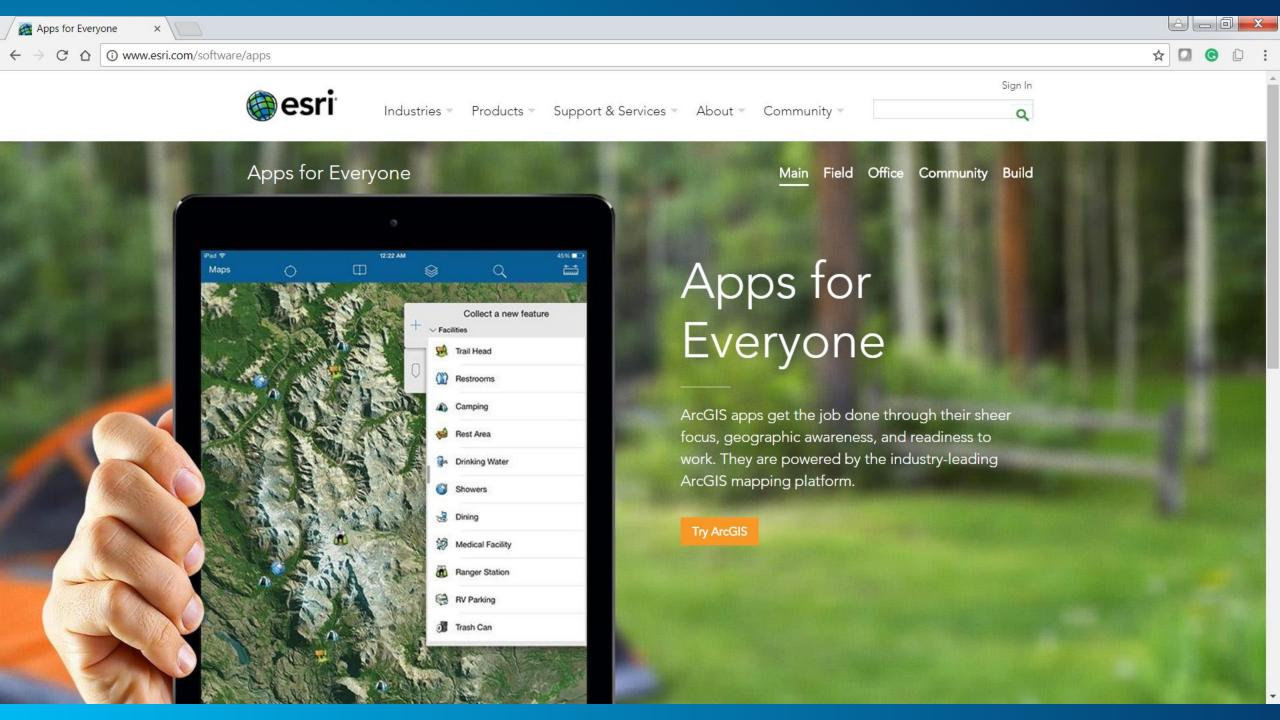
Apps for the office



Apps for the community



App builders





Collector for ArcGIS

Efficient, accurate data collection on smartphones or tablets replaces paper forms. Respond, record, work on- or offline, and sync automatically.





Navigator for ArcGIS

Improve workforce reliability.

Navigate directly to assets even when offline. Interact seamlessly with

Collector for ArcGIS and other apps to save time.



Operations Dashboard for ArcGIS

Get a real-time view and common operating picture. Add data feeds to events or daily operations. Integrate maps, charts, gauges, and histograms.



Explorer for ArcGIS

Access asset data, search for places and features, or sketch on the map to highlight important aspects. Share useful maps with the public.



Workforce for ArcGIS

Staff and apps can work together



Survey123 for ArcGIS

Use a form based survey interface in




Drone2Map for ArcGIS

Straamling the greation of



Industry Specific Apps

lumpstart your work with pre-

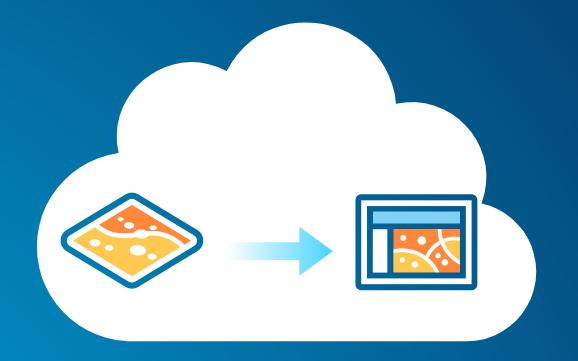












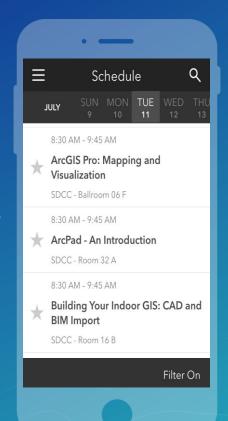


Please Take Our Survey on the Esri Events App!

Download the Esri Events app and find your event



Select the session you attended



Scroll down to find the survey



Complete Answers and Select "Submit"

