

Geoprocessing in Workflow Manager

- LaunchGPTool step
- ExecuteGPTool step
- Output automatically drives workflow
- Invoke GP services
- Workflow Manager Toolbox
- Python API



Geoprocessing in Workflow Manager Python API

Repoint Map Templates

Manage Holds

Create Customized Jobs

Manage Extended
Properties

Execute Steps

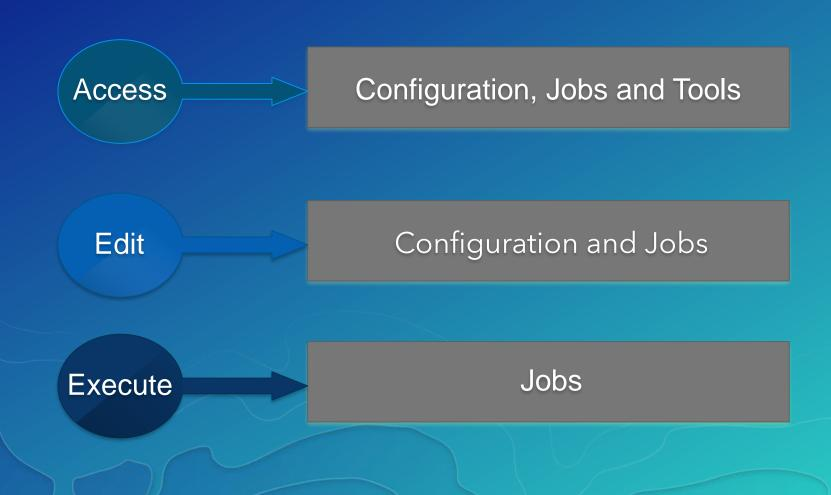
Manage Job Properties

Manage Attachments

Manage Job Maps

Trigger Notifications

Python API





Session Recap

- Python API
- Workflow Manager Step Types
- Workflow Manager Toolbox



Resources

- Geonet
 - https://geonet.esri.com/community/gis/solutions/workflow-manager
- Product Page
 - http://esri.com/workflowmanager
 - https://server.arcgis.com/en/workflow-manager/
- Training
 - http://training.esri.com/
- Samples
 - https://github.com/Esri/workflowmanager-viewer-js
 - https://github.com/Esri/workflowmanager-samples
 - https://github.com/Esri/production-dashboard-js

Sessions and Demonstrations

Tuesday - July 11th

Esri Defense Mapping: Enterprise Production Management

8:30am - 9:45 Omni Ballroom C

ArcGIS Workflow Manager: An Introduction

10:15am - 11:30 SDCC Room 32A

Esri Production Mapping: Distributed Generalization Workflows

12:30pm - 1:15pm SDCC Demo Theatre 03

ArcGIS Workflow Manager: Managing Workflows via the Server Extension

1:30pm - 2:15 SDCC Demo Theatre 08

ArcGIS Workflow Manager and ArcGIS Workforce Integration

4:30pm - 5:15 SDCC Demo Theatre 06

Wednesday - July 12th

ArcGIS Extensions: Tools for Improving Data and Map Production

8:30am - 9:45 SDCC Demo Theatre 06

ArcGIS Workflow Manager: Getting Started with Out-Of-The-Box Templates

9:30am - 10:15 SDCC Demo Theatre 06

ArcGIS Workflow Manager: Advanced Topics

10:15am - 11:30 SDCC Room 31

ArcGIS Workflow Manager: Integrate Tasks into Your Workflow Process

11:30am - 12:15 SDCC Demo Theater 06

ArcGIS Workflow Manager: Integrating Geoprocessing and Python into Your Business Processes 3:30pm - 4:15 SDCC Demo Theater 06

Esri Production Mapping: Automate Map Production with ArcGIS Workflow Manager 3:30pm - 4:15 SDCC Demo Theater 03

Sessions and Demonstrations

Thursday - July 13th

Supporting Daily Workflows with Tools

8:30am - 9:45 SDCC - Room 29 A

ArcGIS Extensions: Tools for Improving Data and Map Production

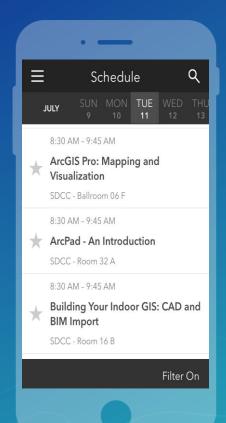
3:15pm - 4:30 SDCC - Ballroom 06 B

Please Take Our Survey on the Esri Events App!

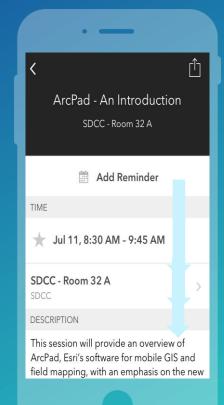
Download the Esri Events app and find your event



Select the session you attended



Scroll down to find the survey



Complete Answers and Select "Submit"



